



Notes 1. Coordinate System: NAD 1983 UTM Zone 10N 2. Background: ESRI World Imagery web mapping service 2020 3. Sources: Stantec 2020; ESRI 2020; BLM 2020

Disclaimer: This document has been prepared based on information provided by others as cited in the Notes section. Stantec has not verified the accuracy and/or completeness of this information and shall not be responsibility for data supplied in electronic format, and the recipient accepts full responsibility for verifying the accuracy and/or completeness of the data.

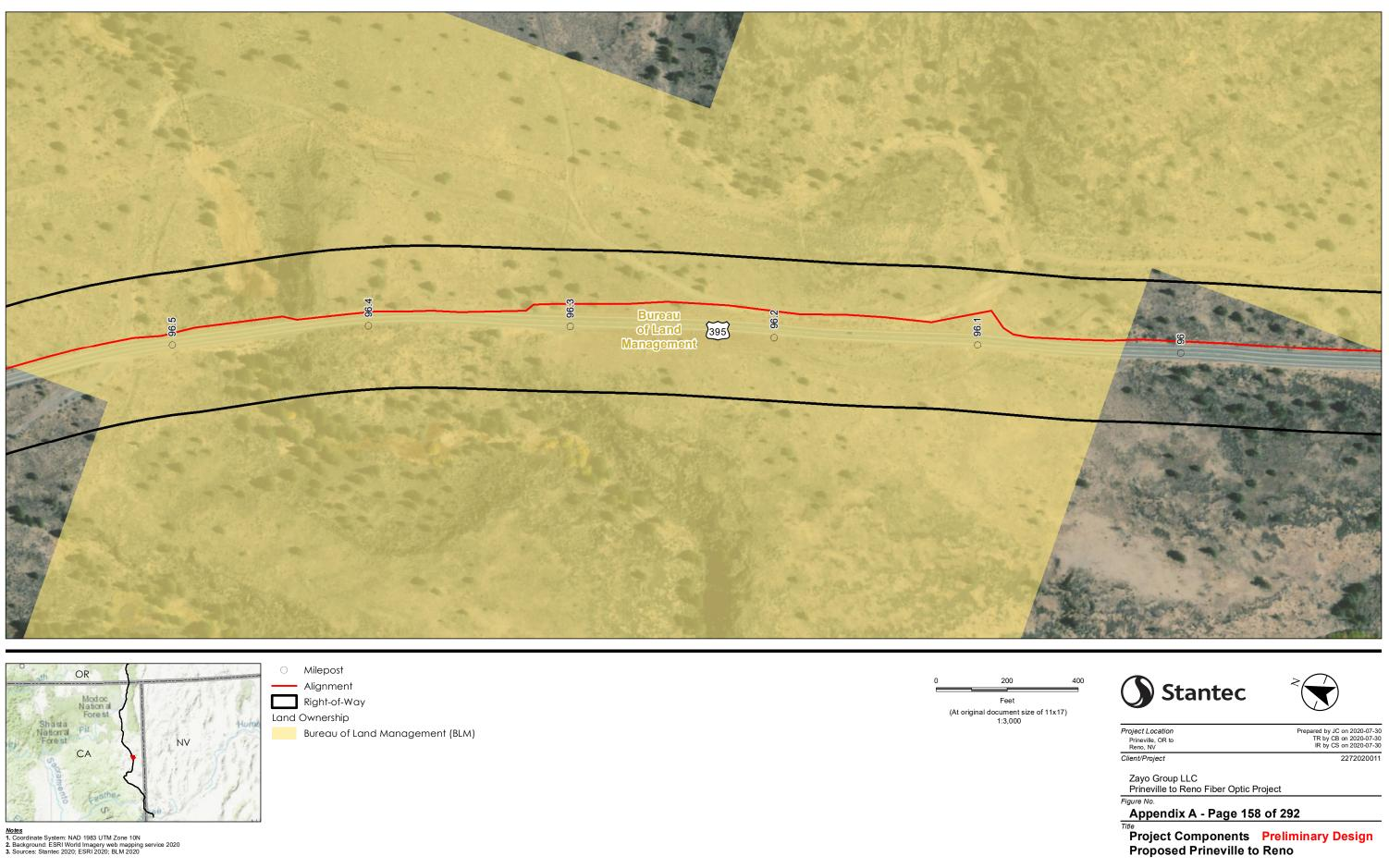
2272020011

Zayo Group LLC Prineville to Reno Fiber Optic Project

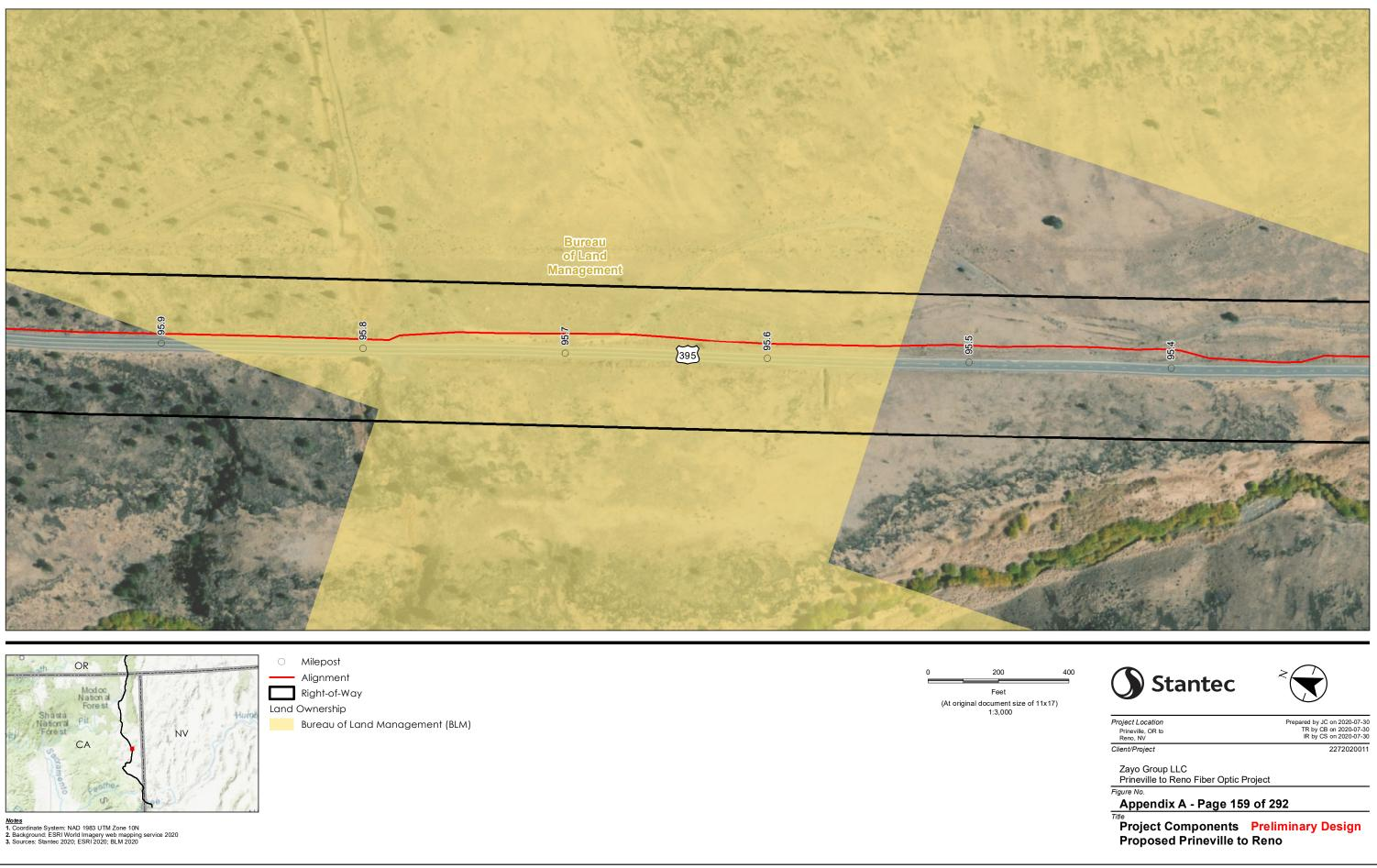
Figure No.

Appendix A - Page 157 of 292

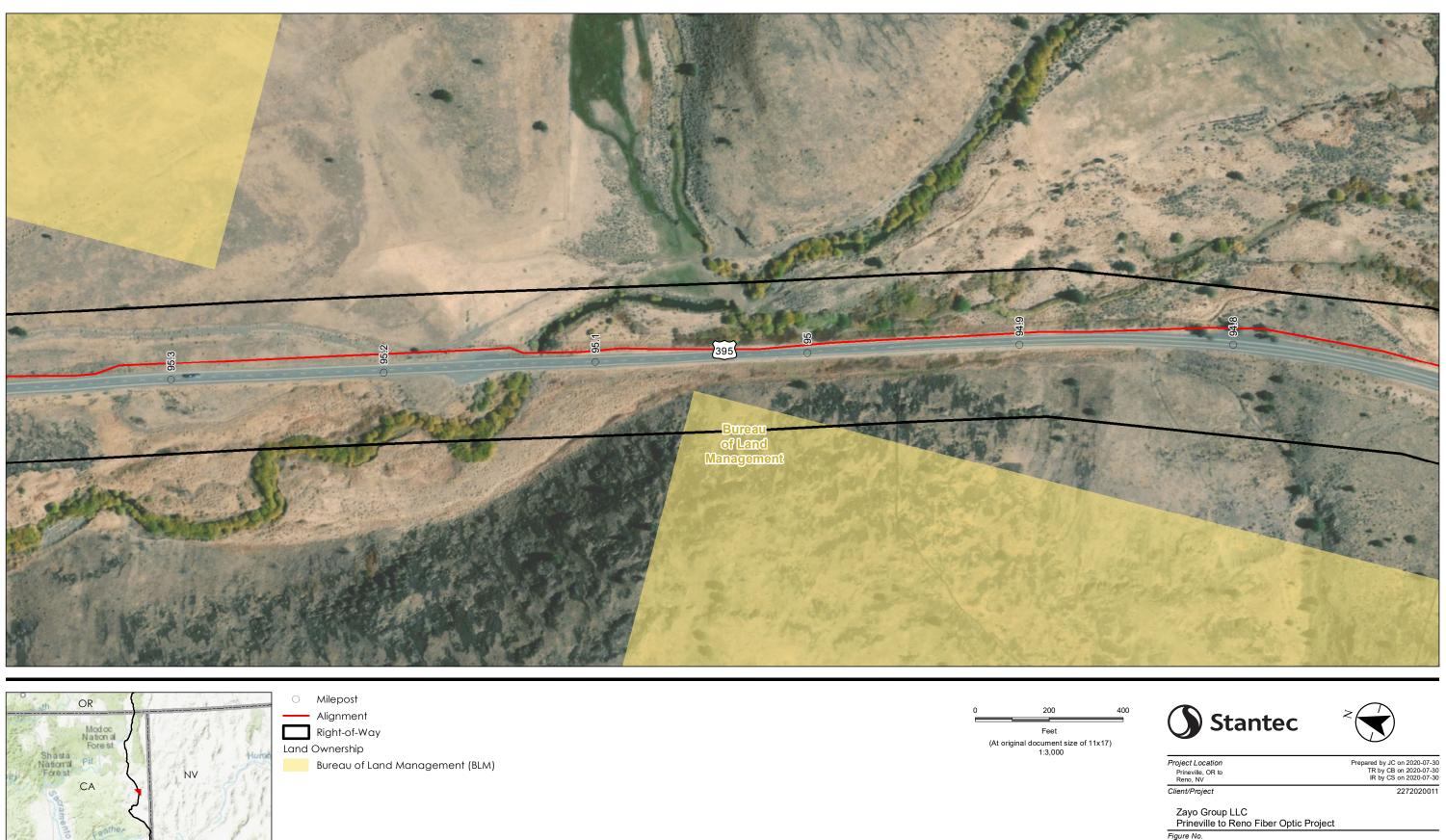
Title Project Components Preliminary Design Proposed Prineville to Reno











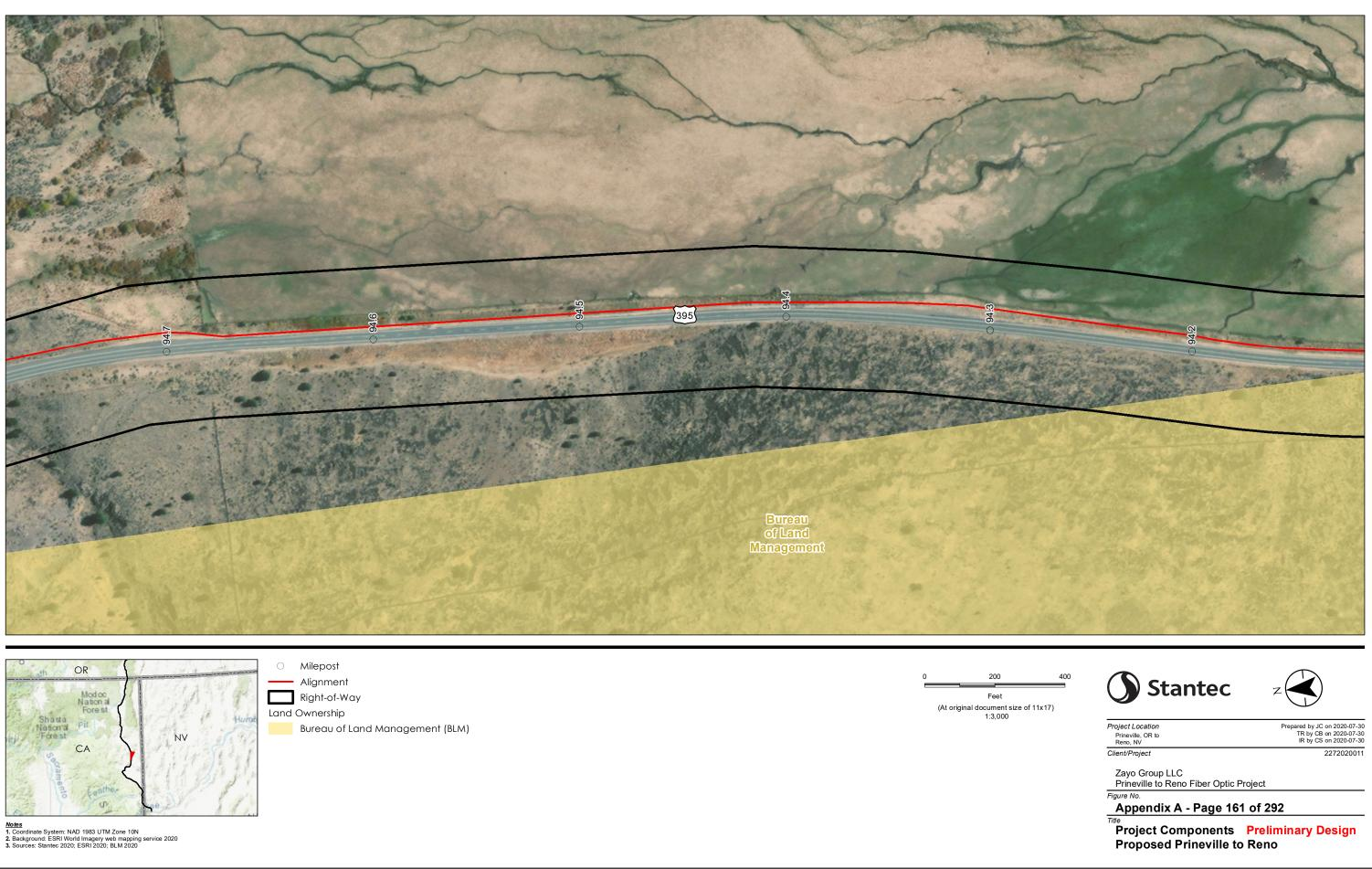


Notes 1. Coordinate System: NAD 1983 UTM Zone 10N 2. Background: ESRI World Imagery web mapping service 2020 3. Sources: Stantec 2020; ESRI 2020; BLM 2020

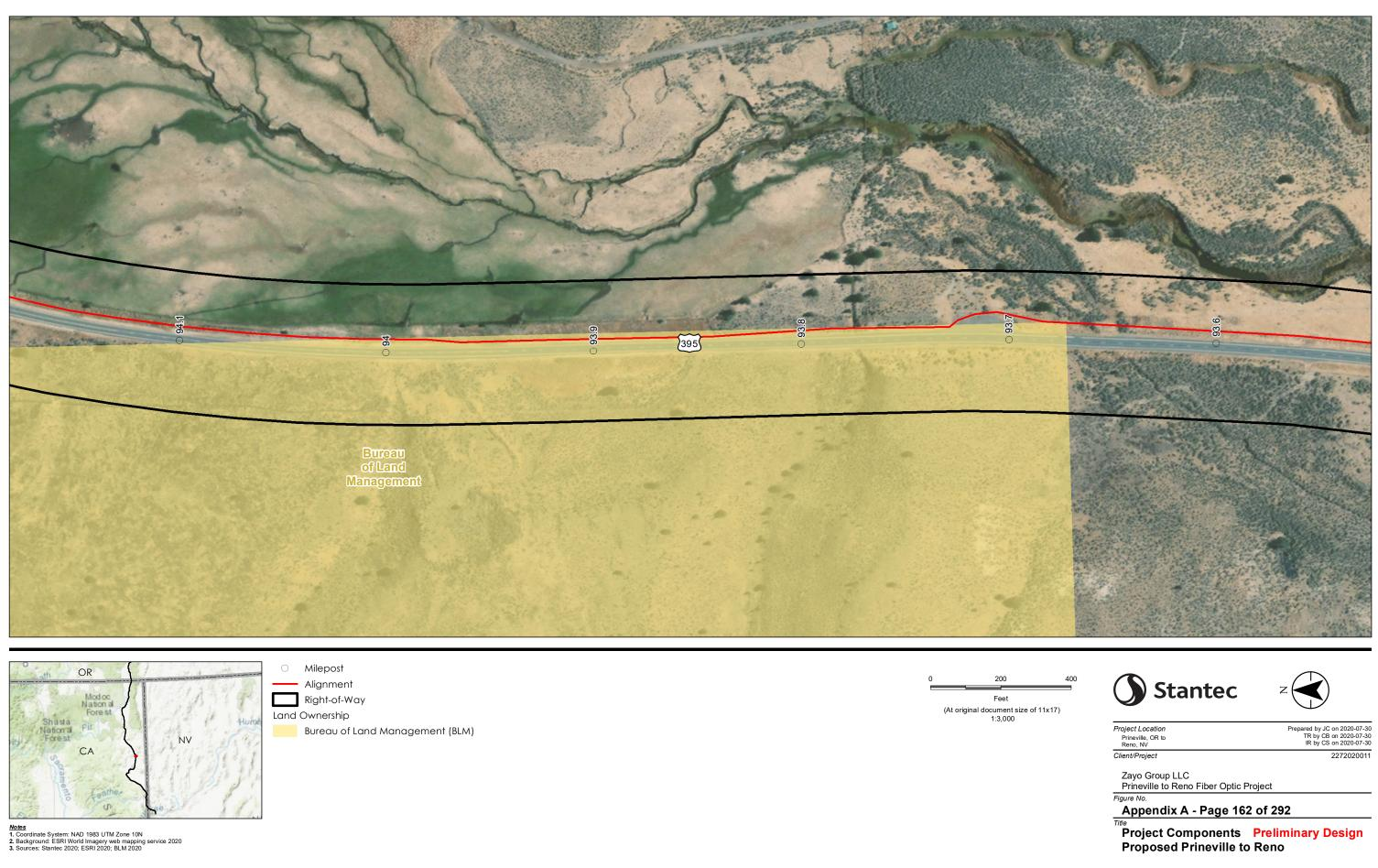
Disclaimer: This document has been prepared based on information provided by others as cited in the Notes section. Stantec has not verified the accuracy and/or completeness of this information and shall not be responsibility for data supplied in electronic format, and the recipient accepts full responsibility for verifying the accuracy and/or completeness of the data.

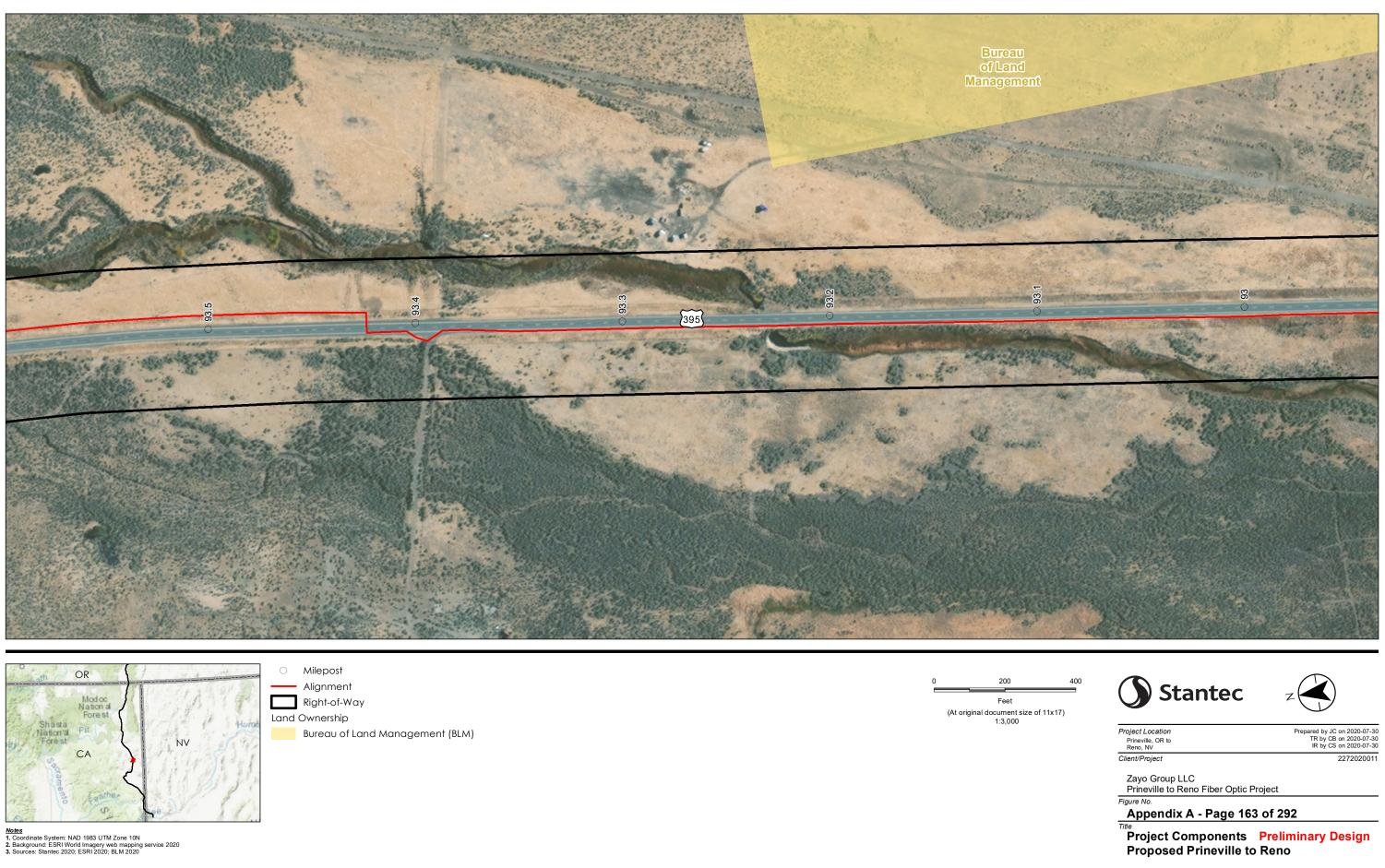
Appendix A - Page 160 of 292

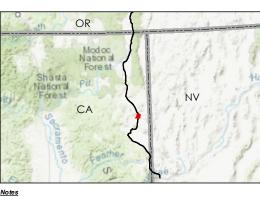
Title Project Components Preliminary Design Proposed Prineville to Reno

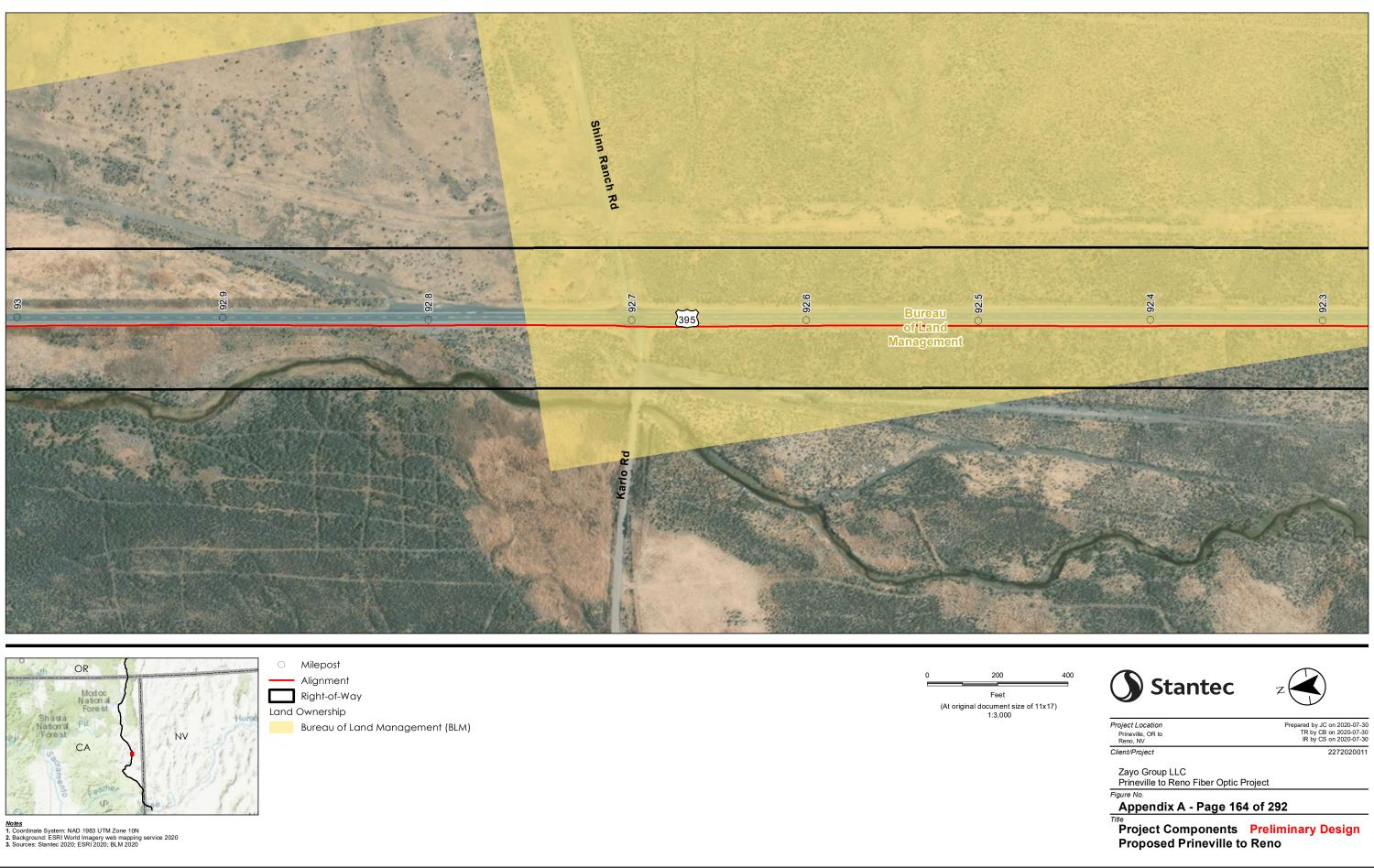




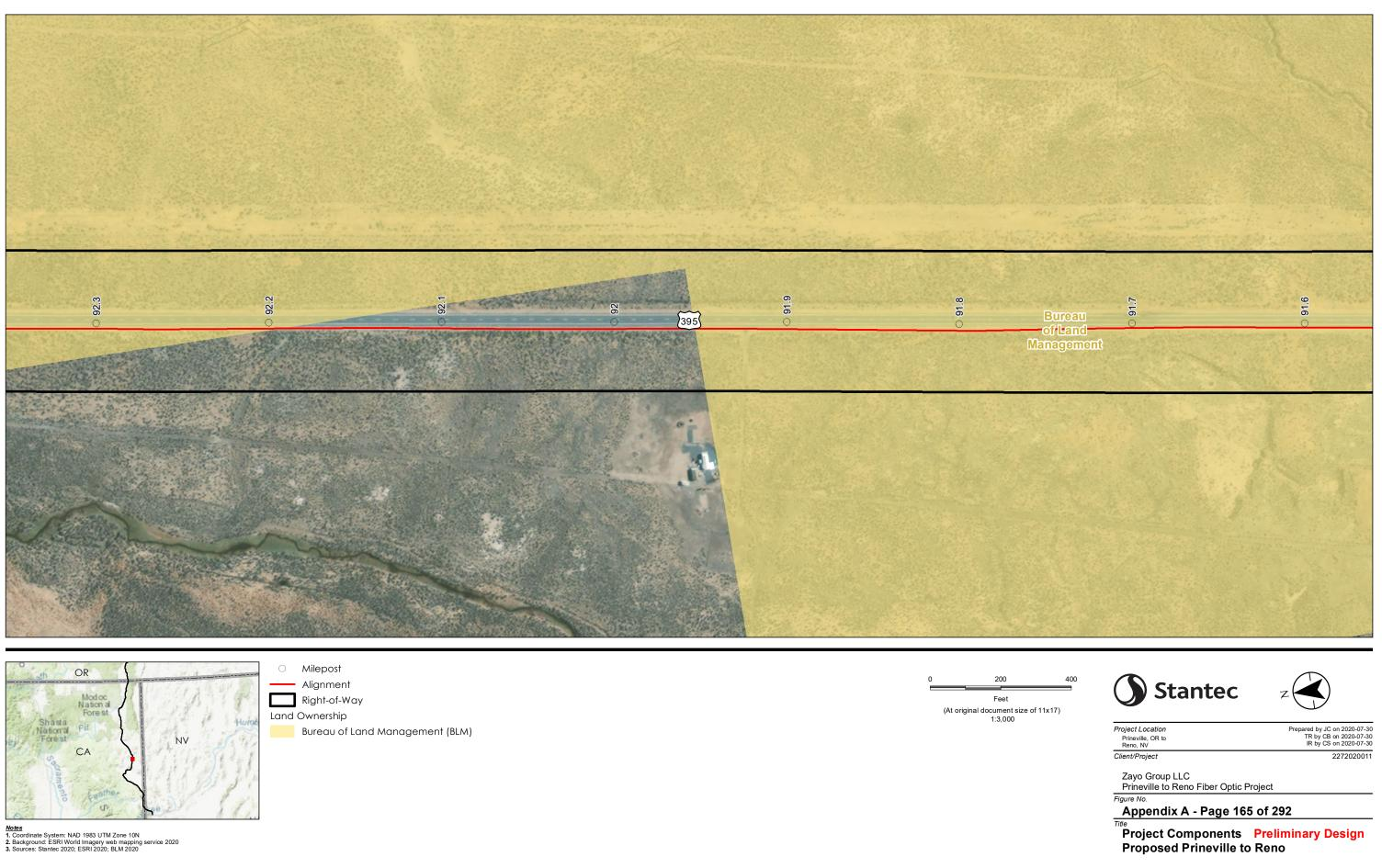




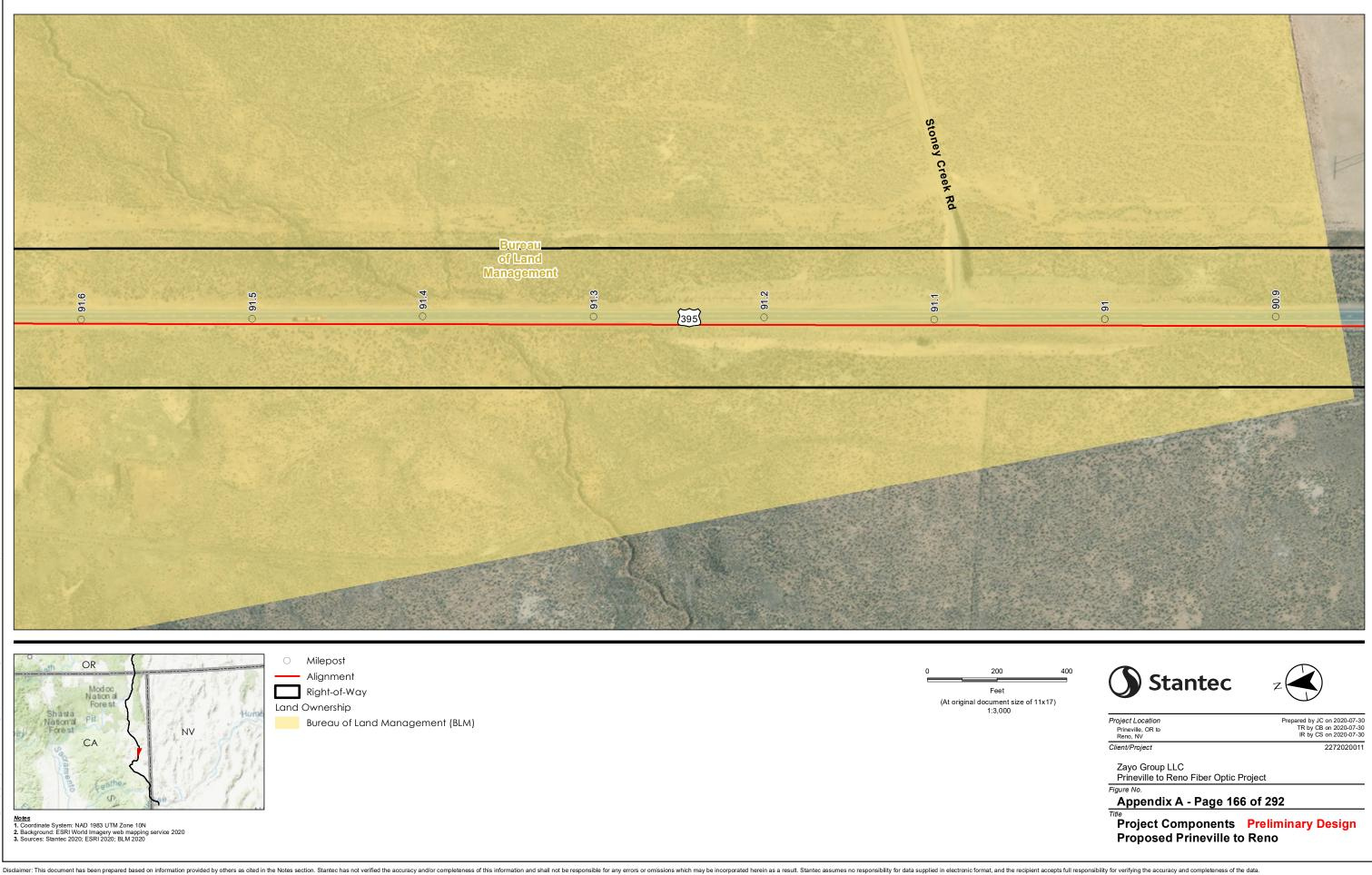




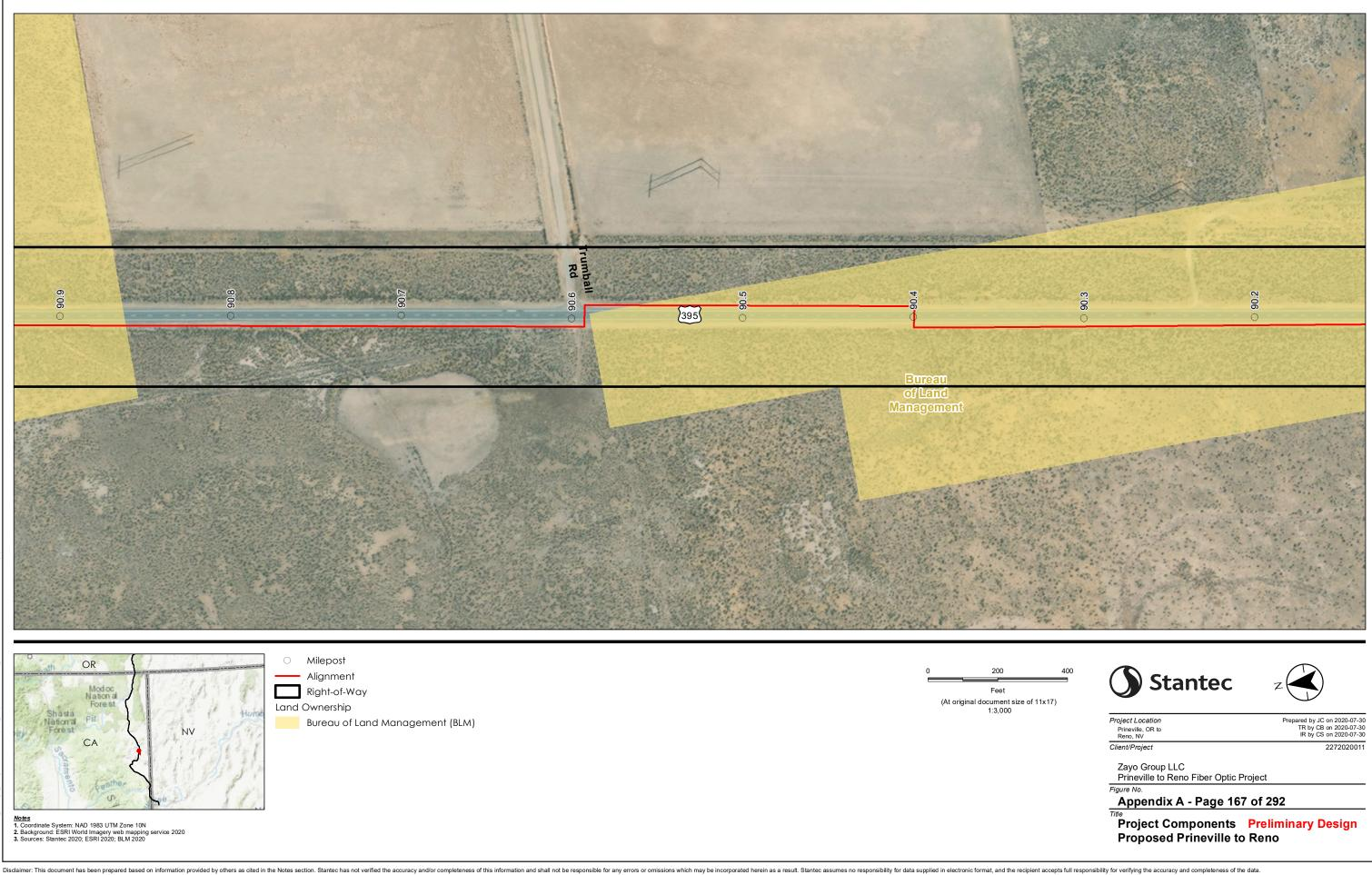




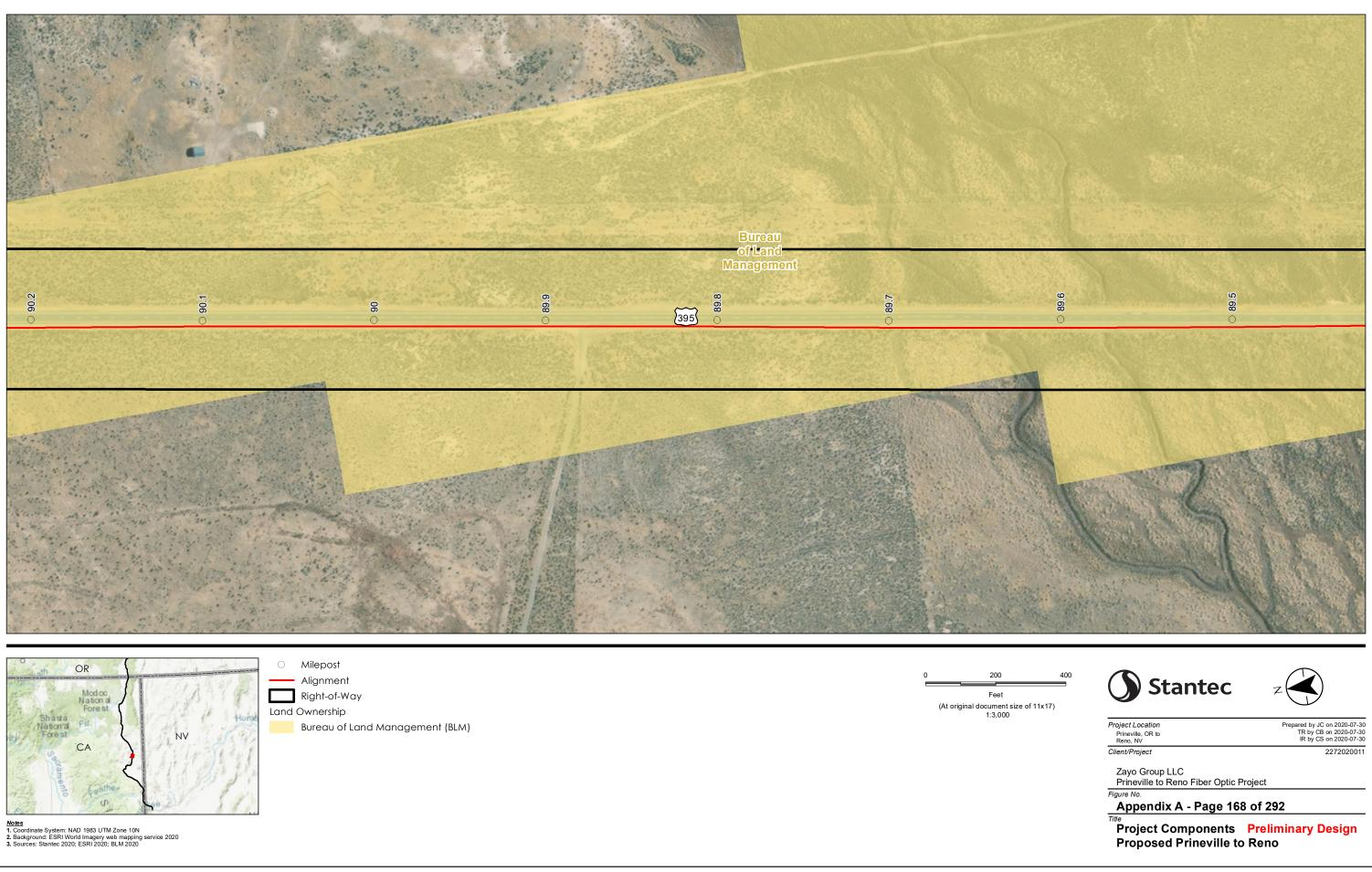




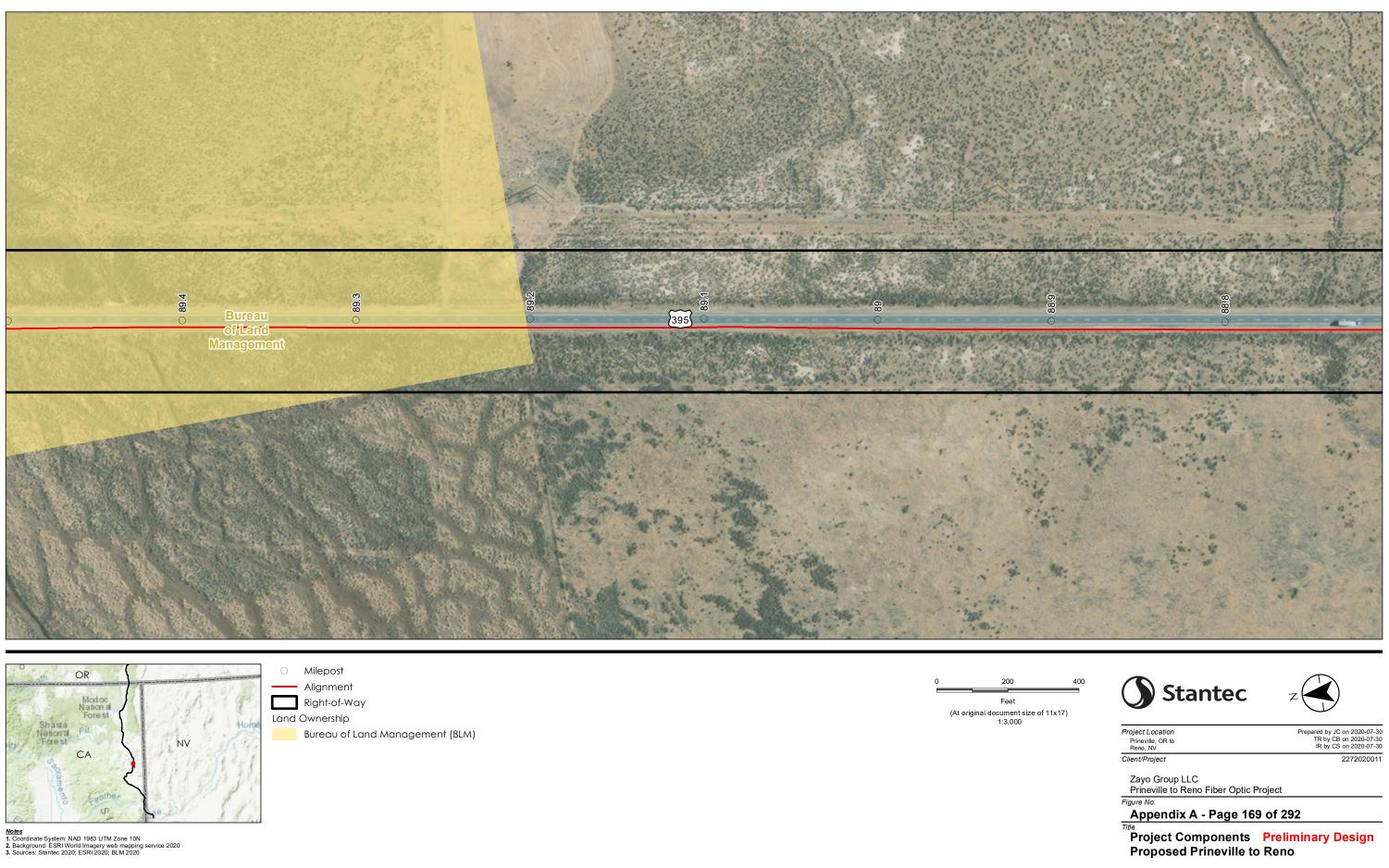




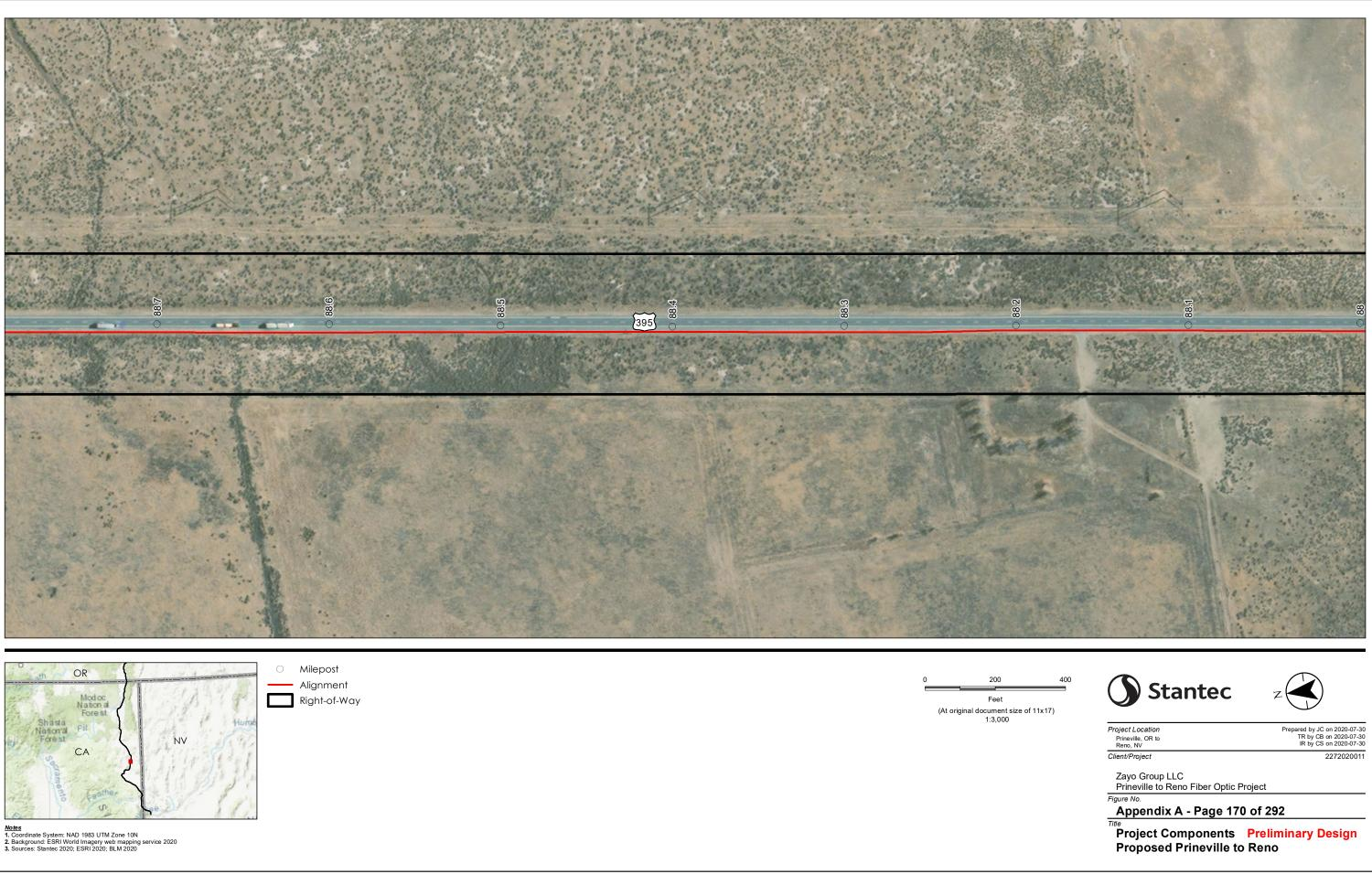





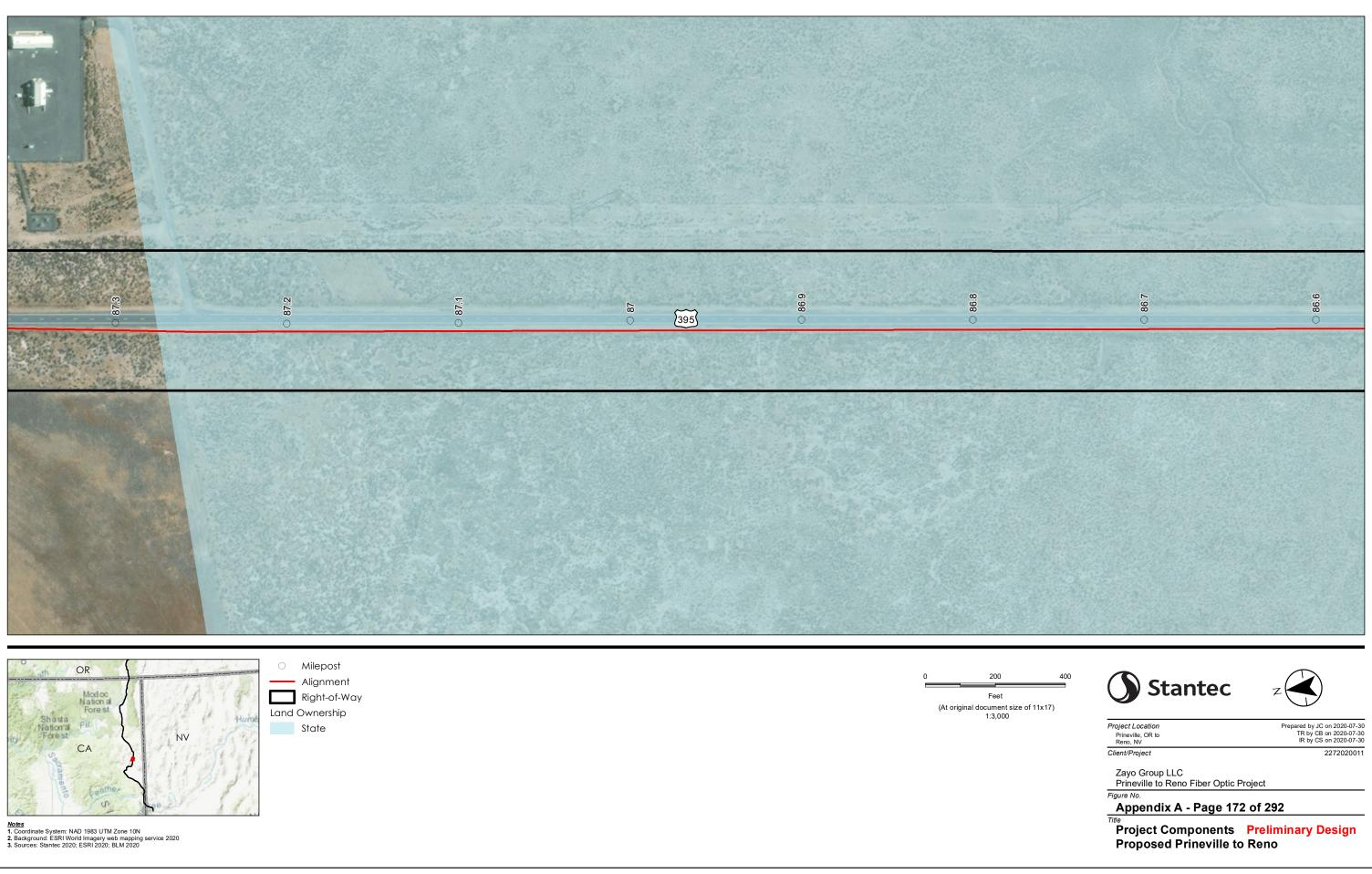


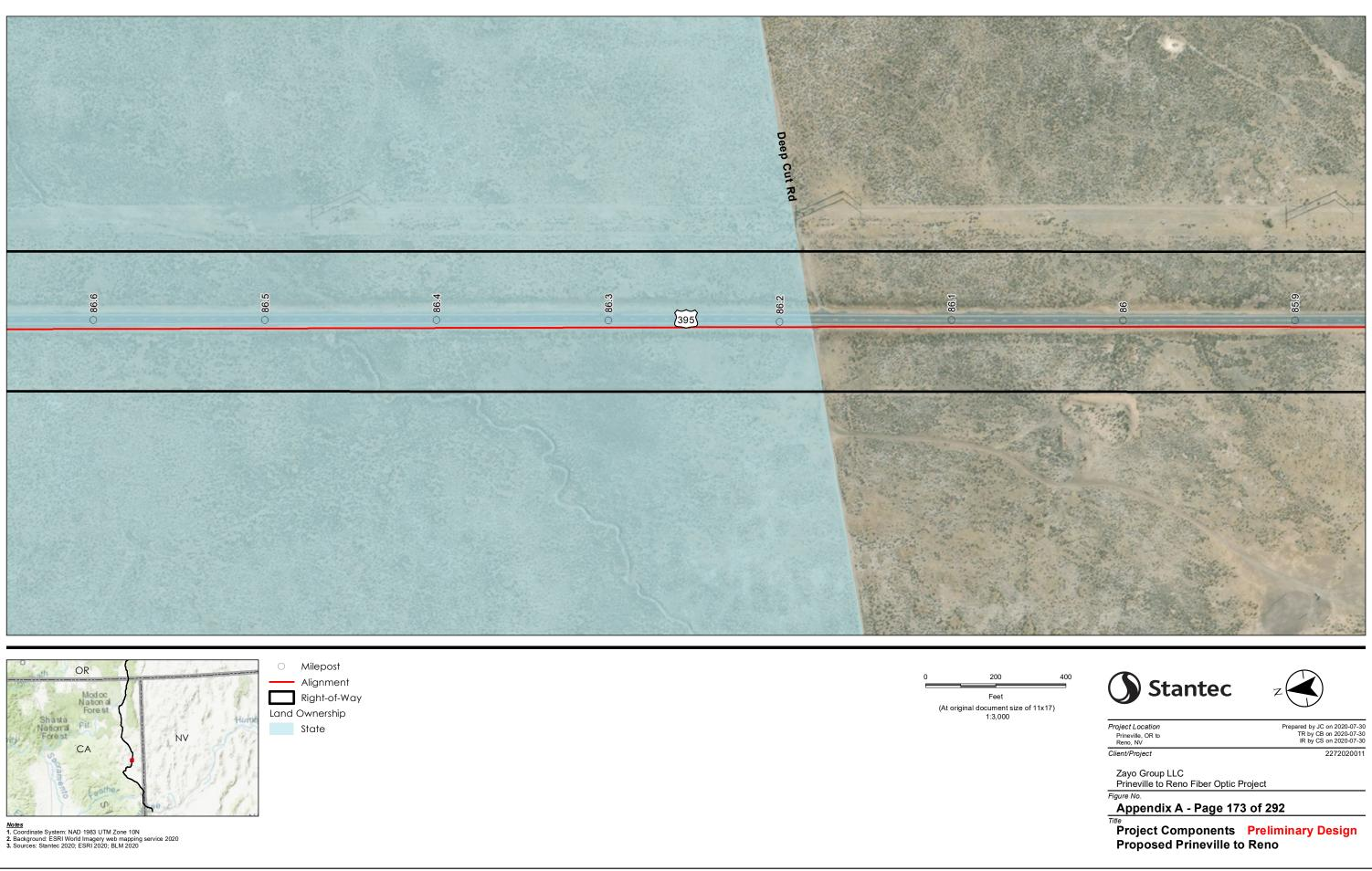


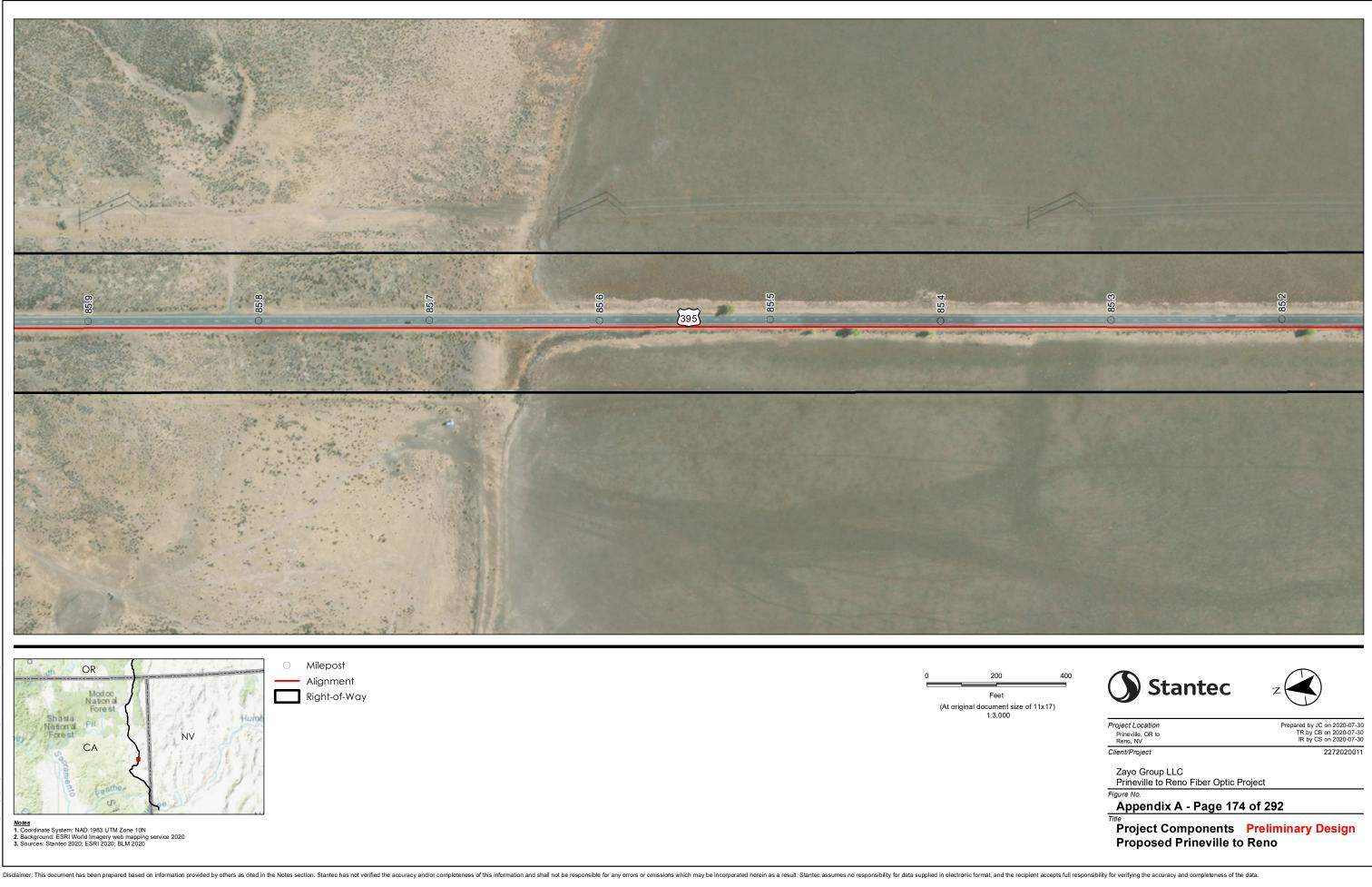








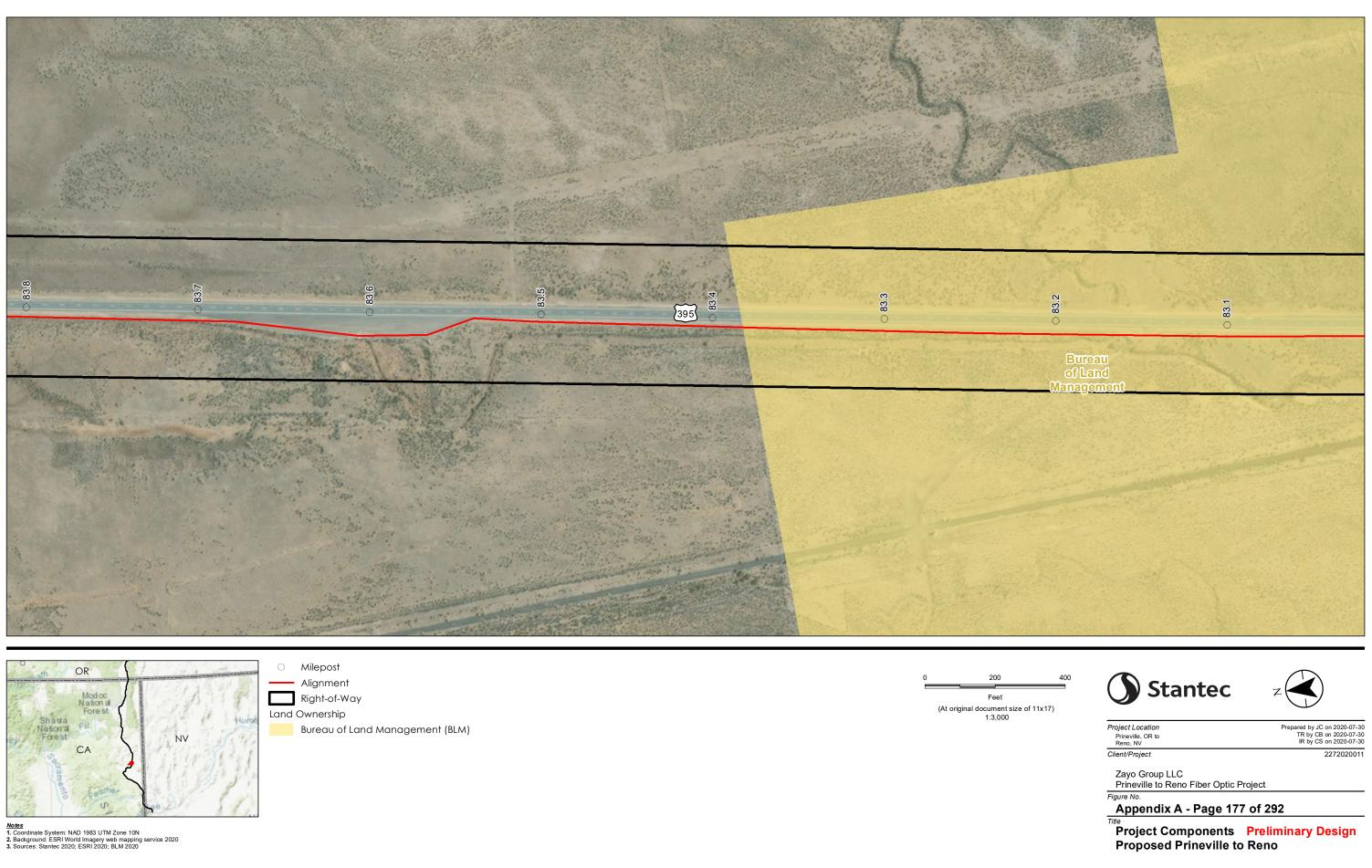




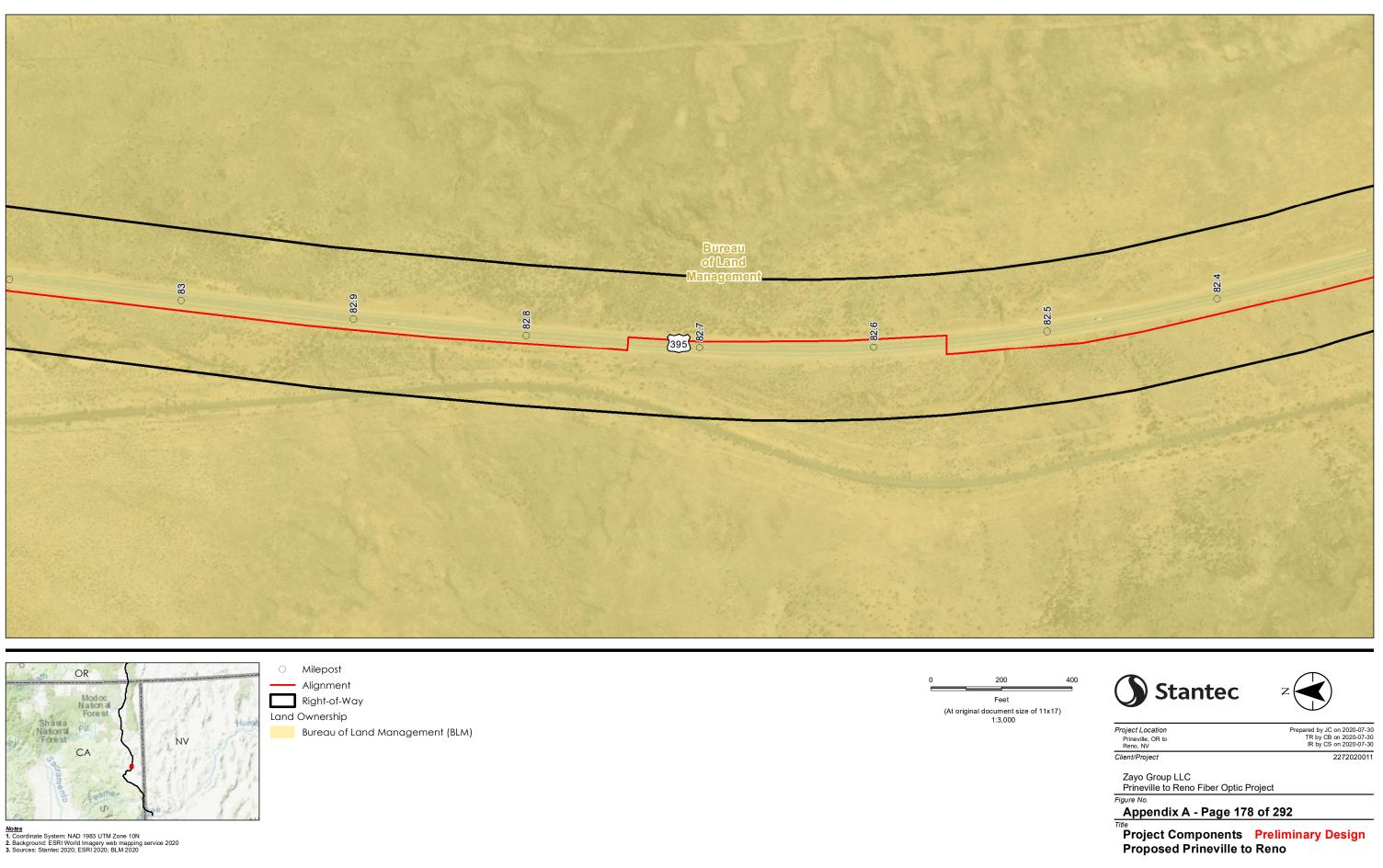




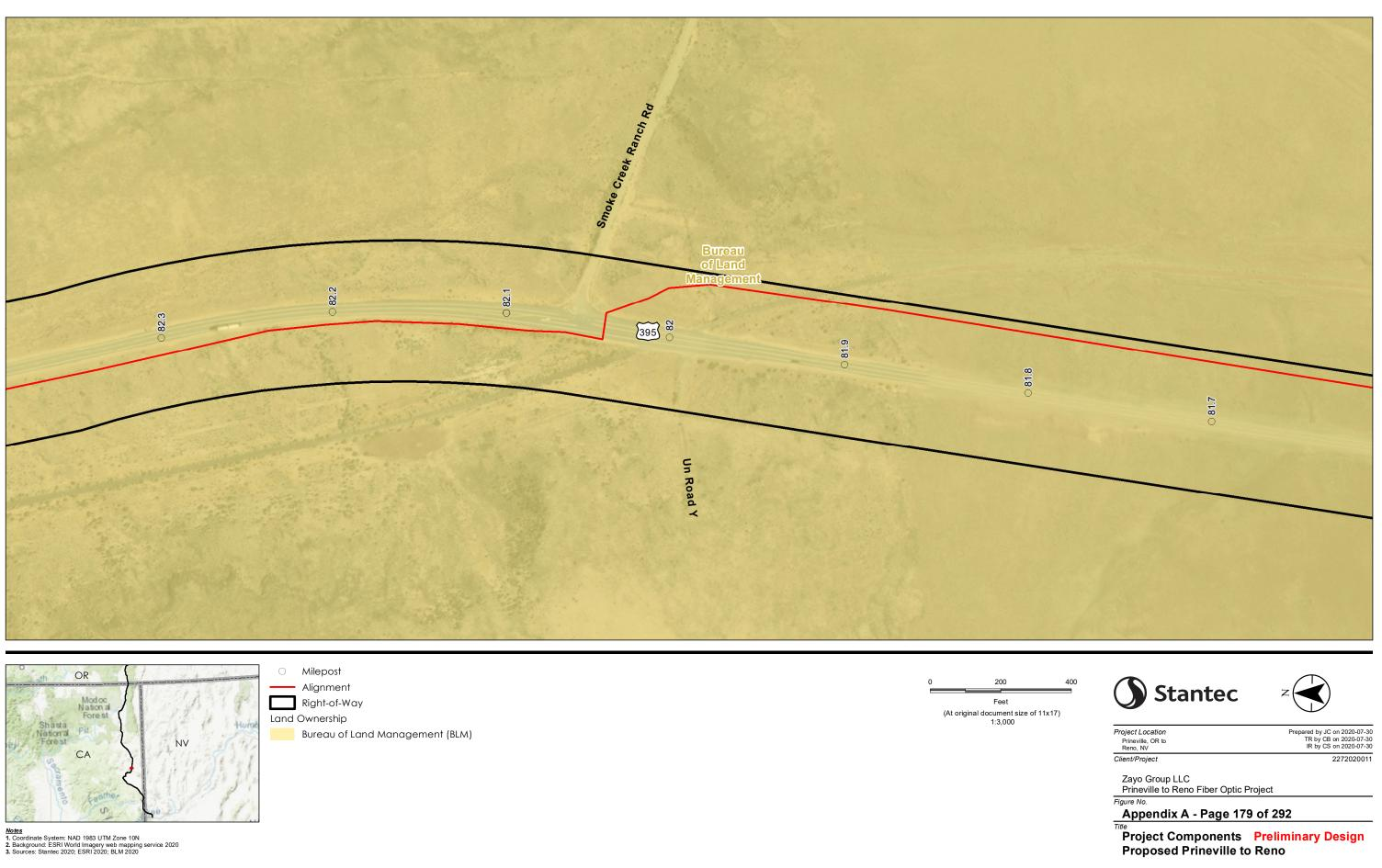




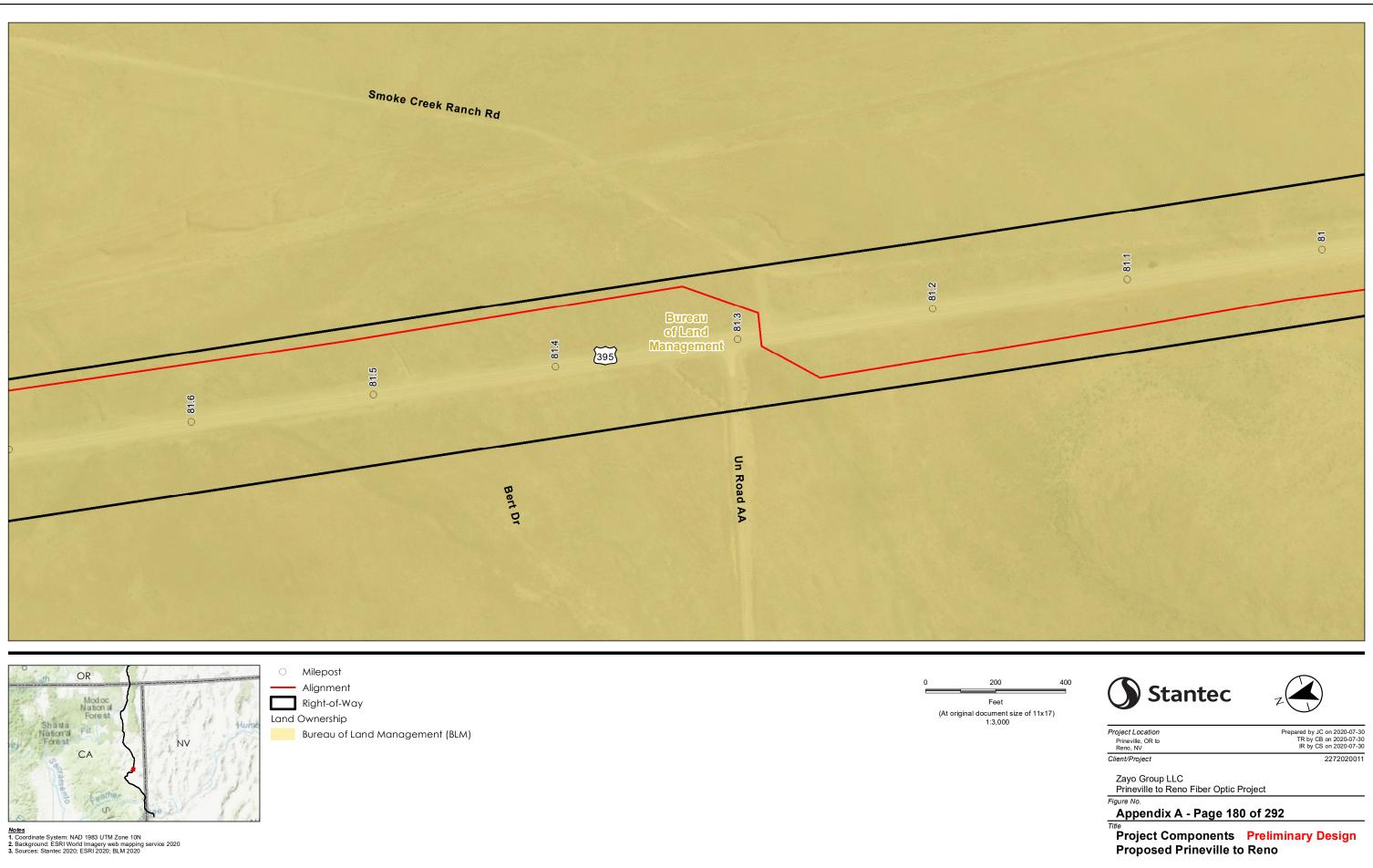


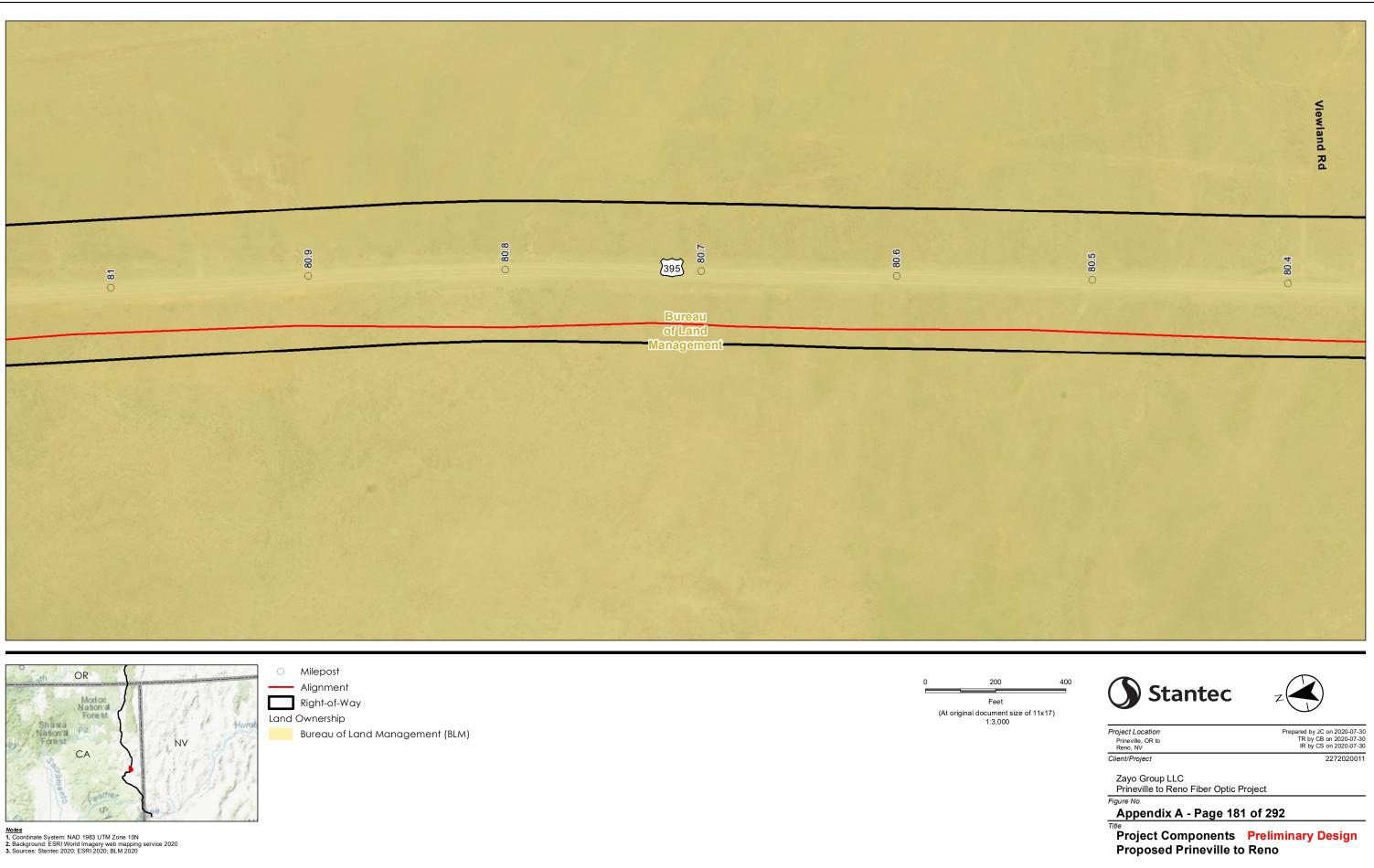


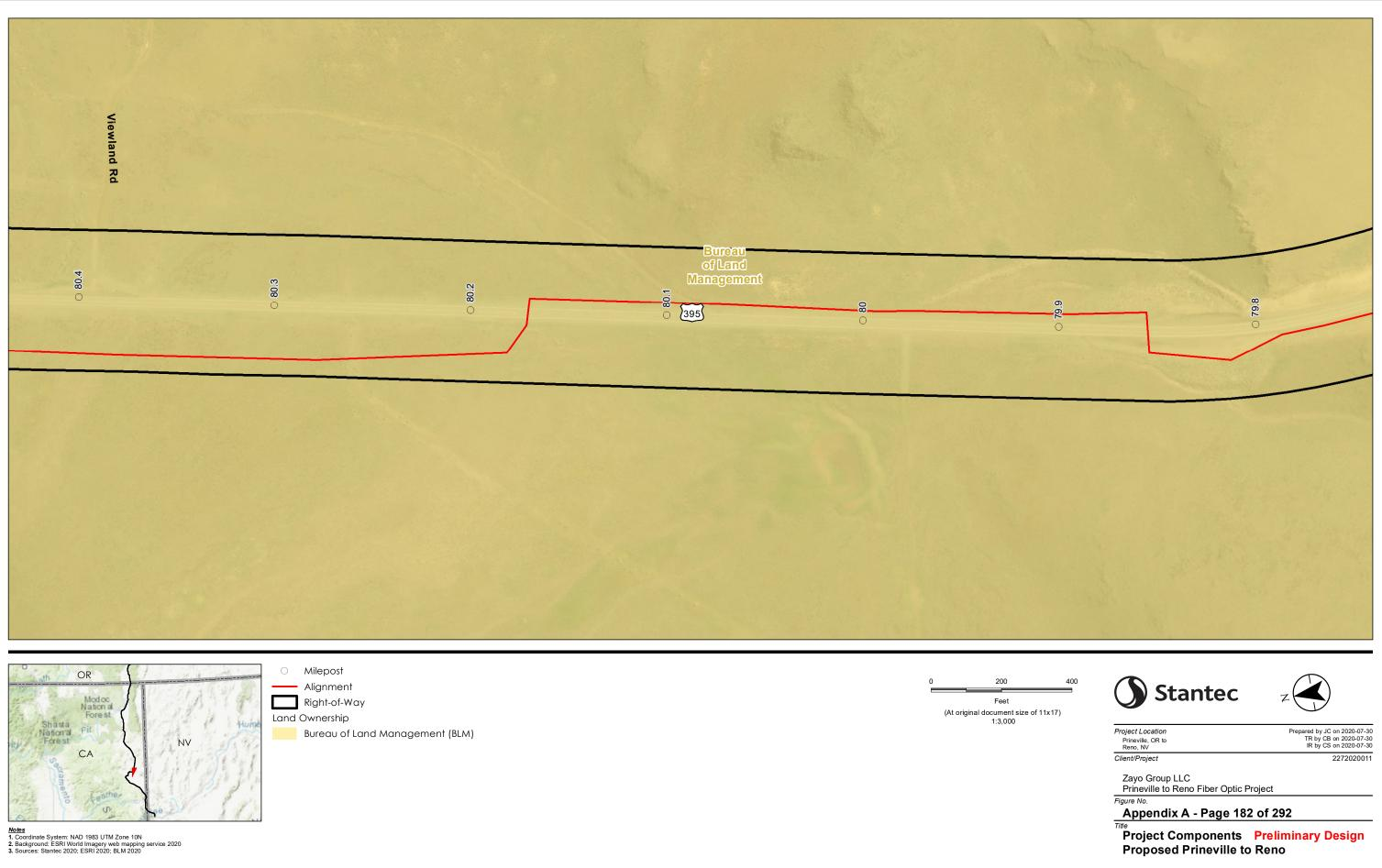


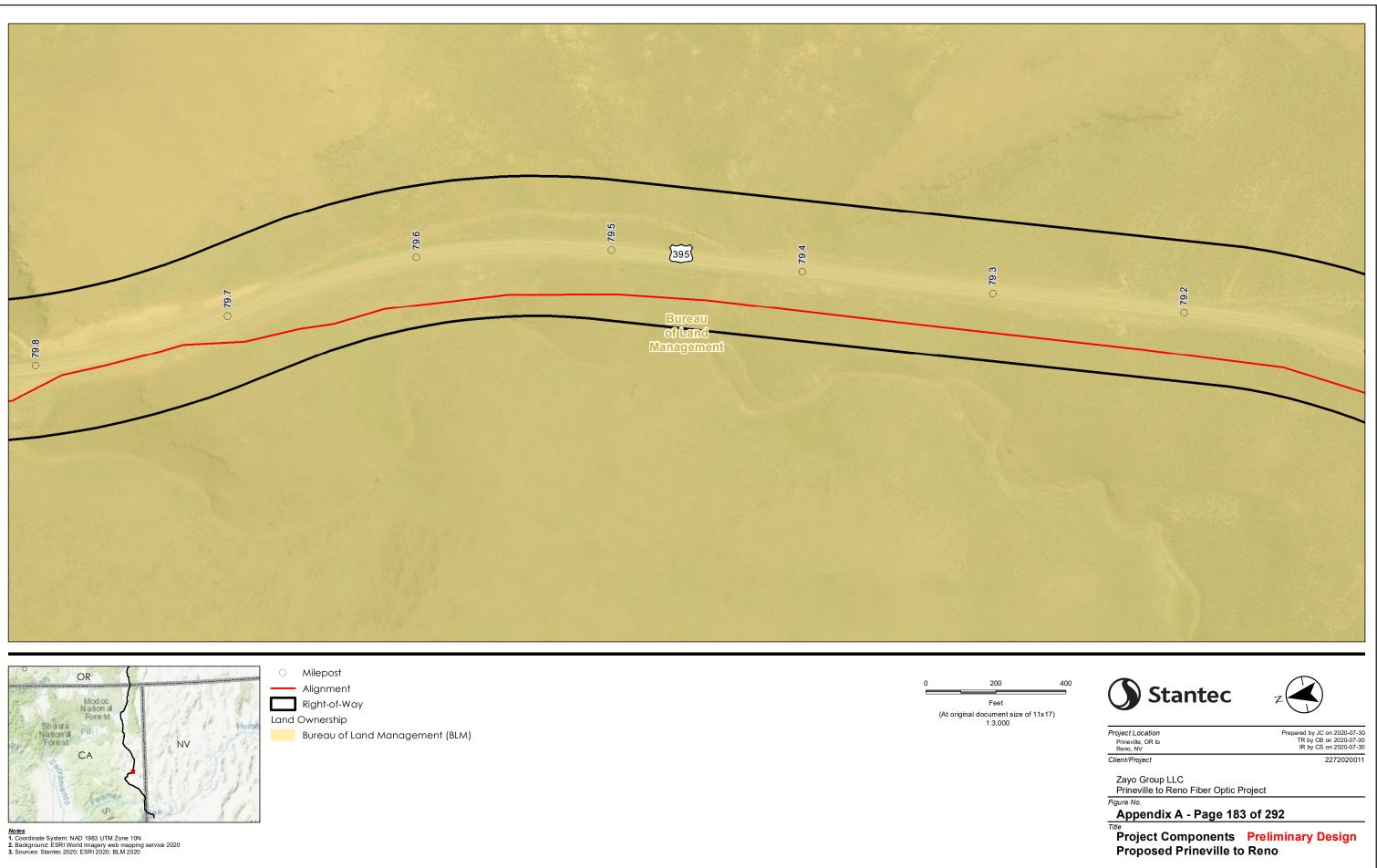


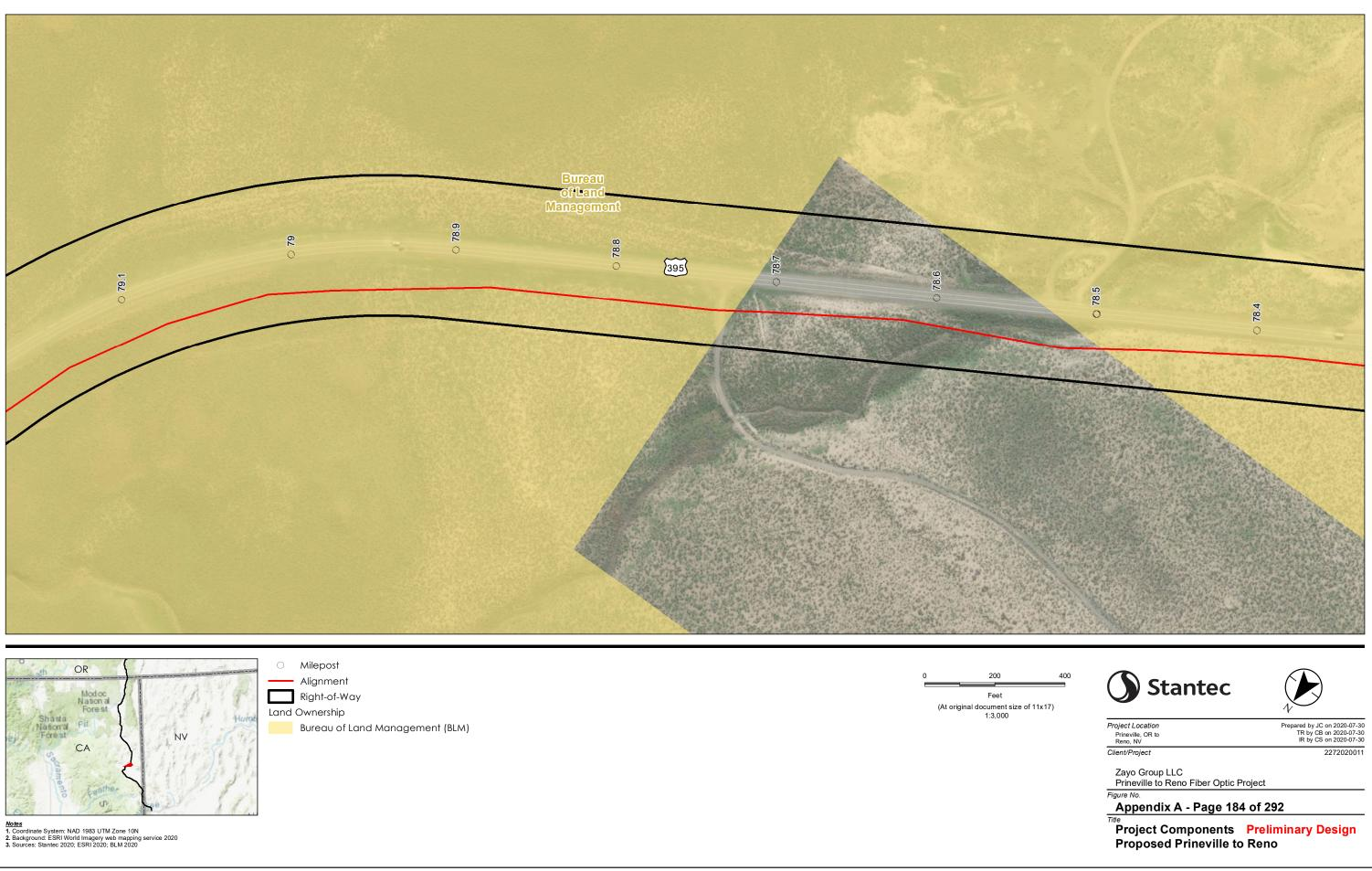




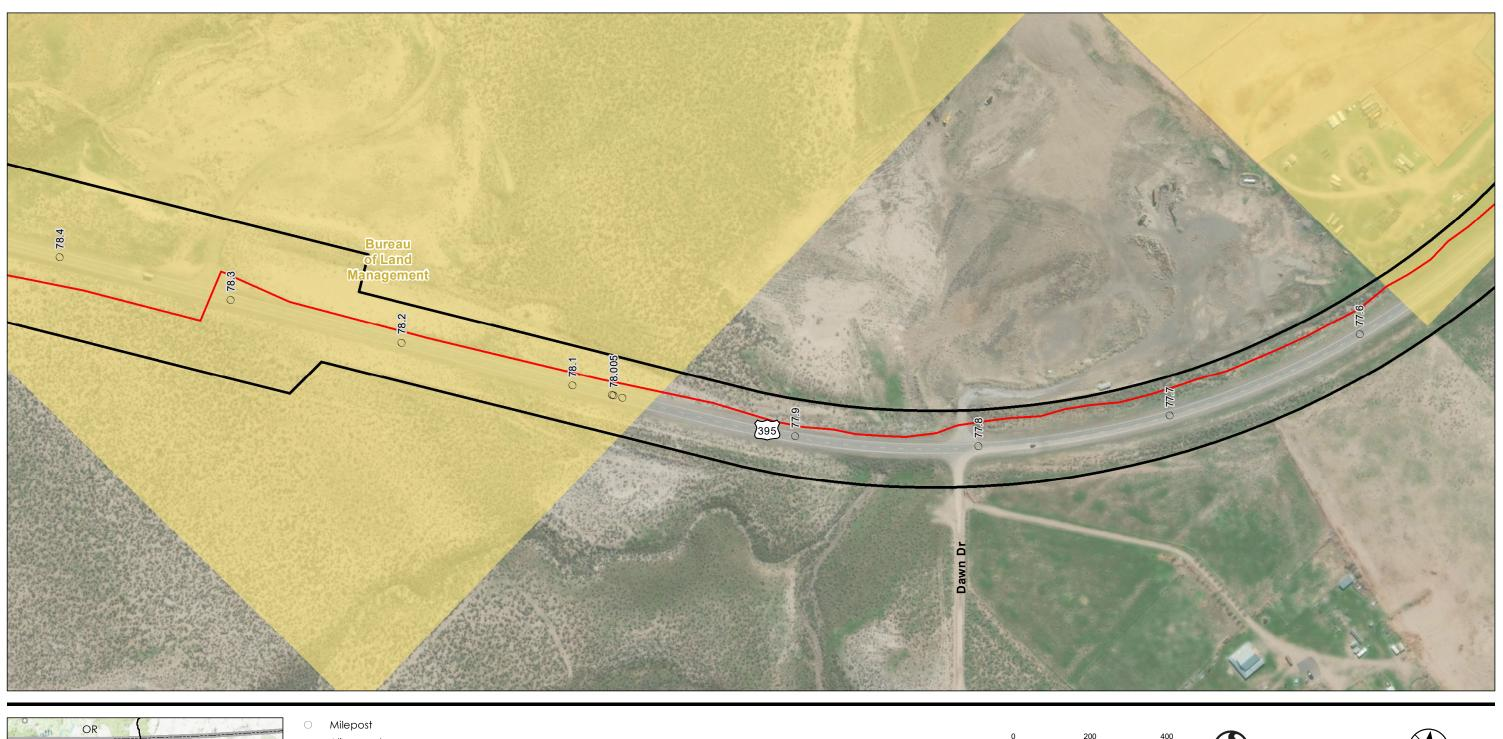














- Alignment Right-of-Way Land Ownership Bureau of Land Management (BLM) Feet

(At original document size of 11x17) 1:3,000



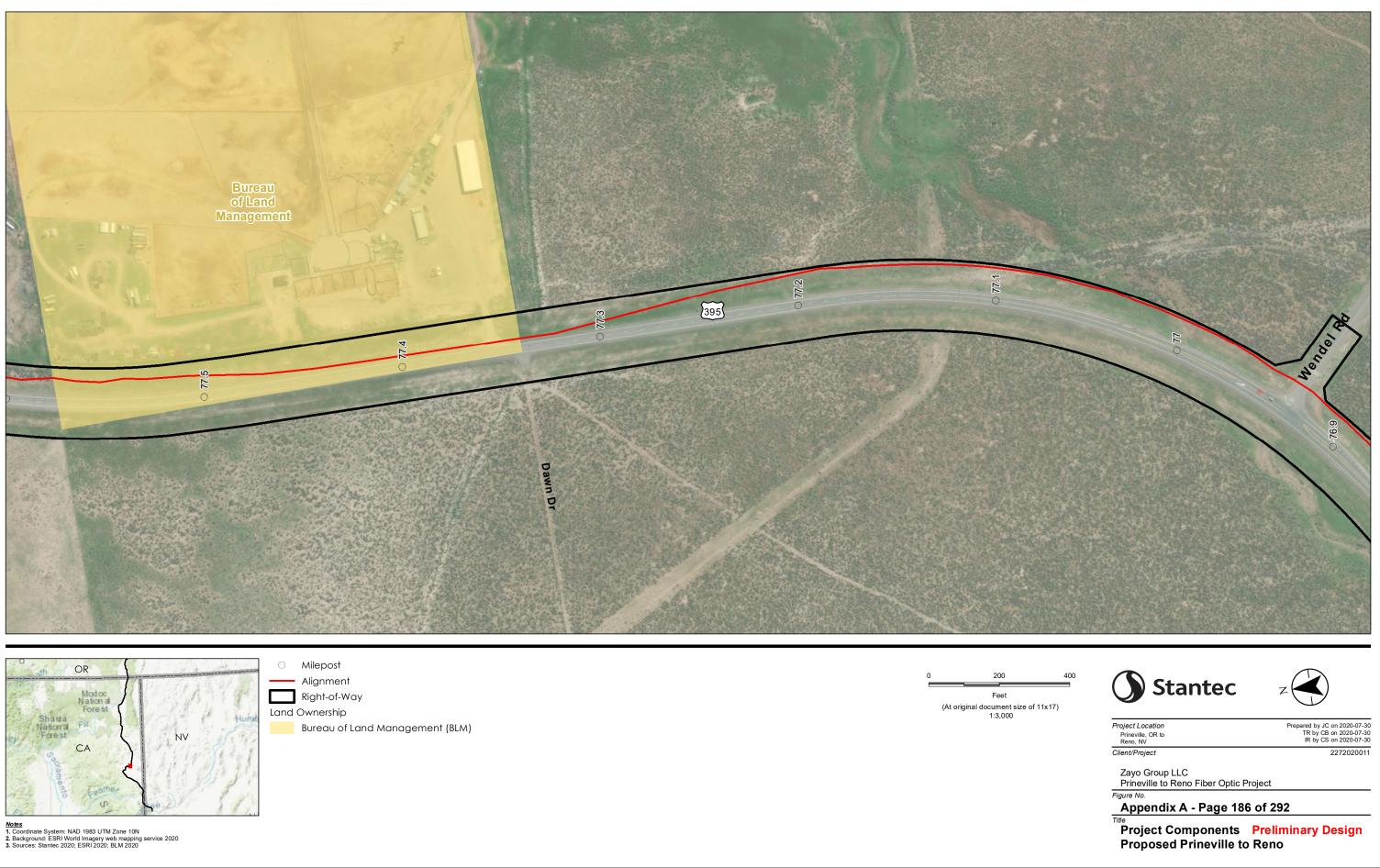
Project Location Prineville, OR to Reno, NV Client/Project

Prepared by JC on 2020-07-30 TR by CB on 2020-07-30 IR by CS on 2020-07-30 2272020011

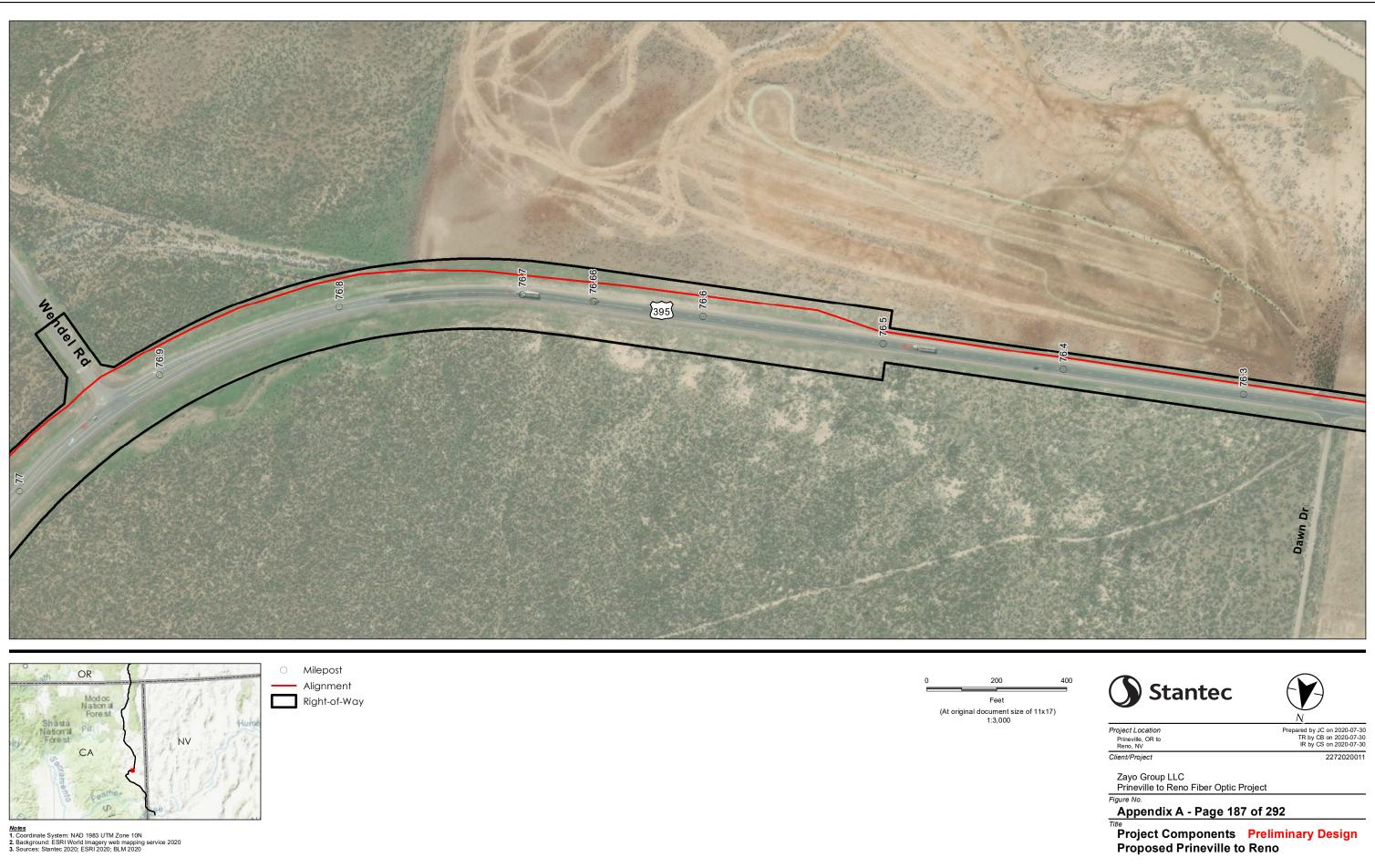
Zayo Group LLC Prineville to Reno Fiber Optic Project Figure No.

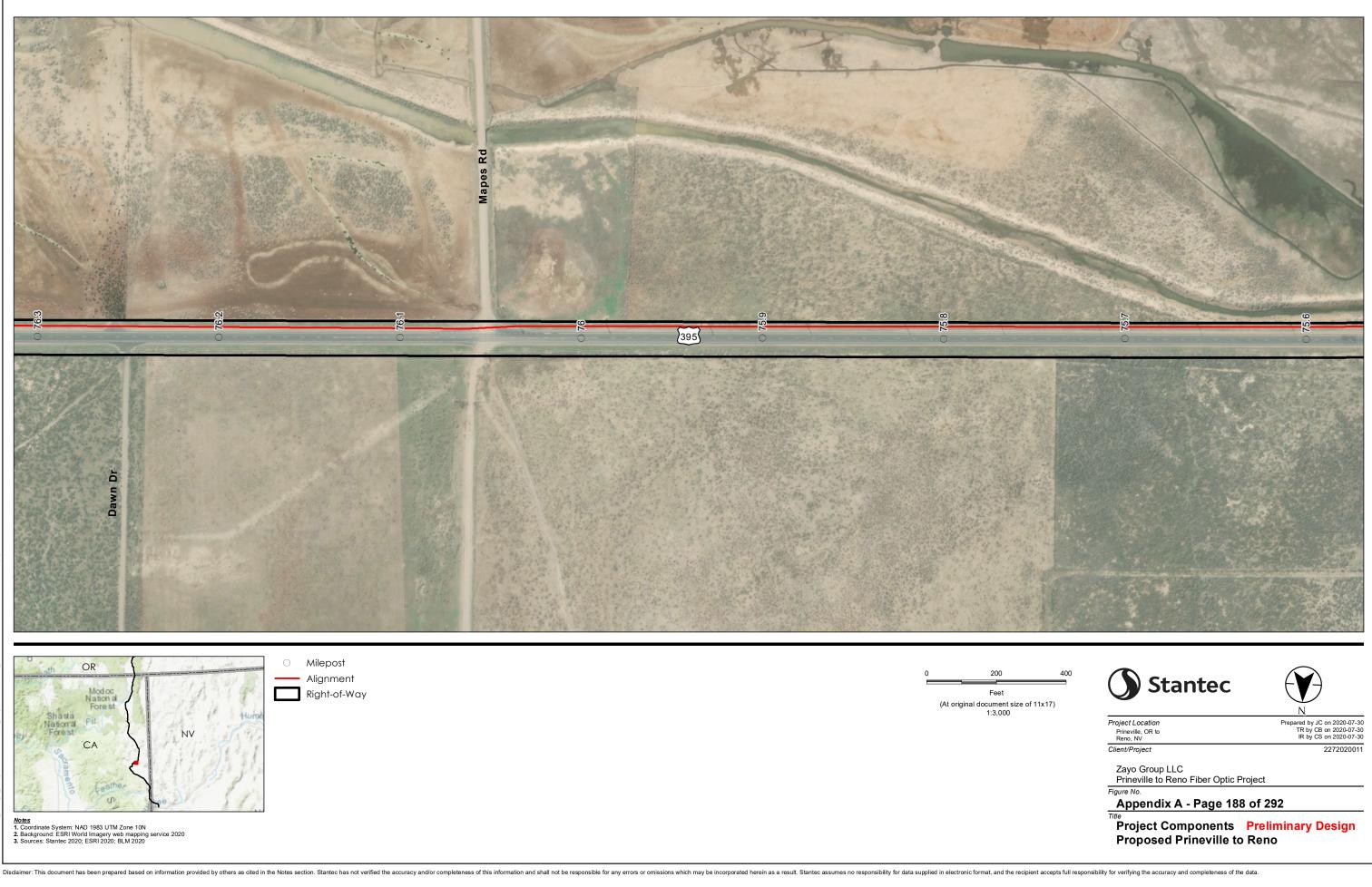
Appendix A - Page 185 of 292

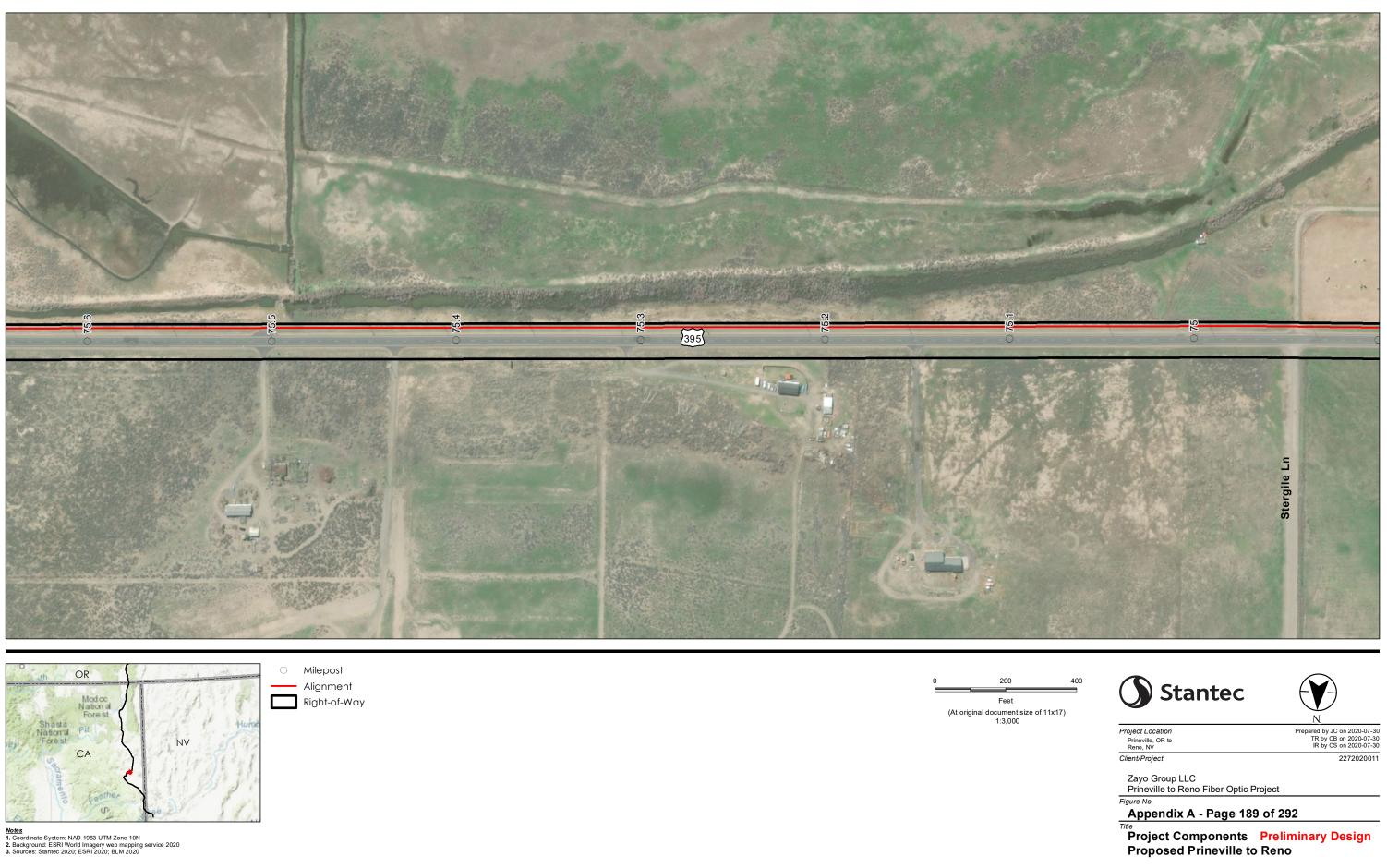
Title Project Components Preliminary Design Proposed Prineville to Reno



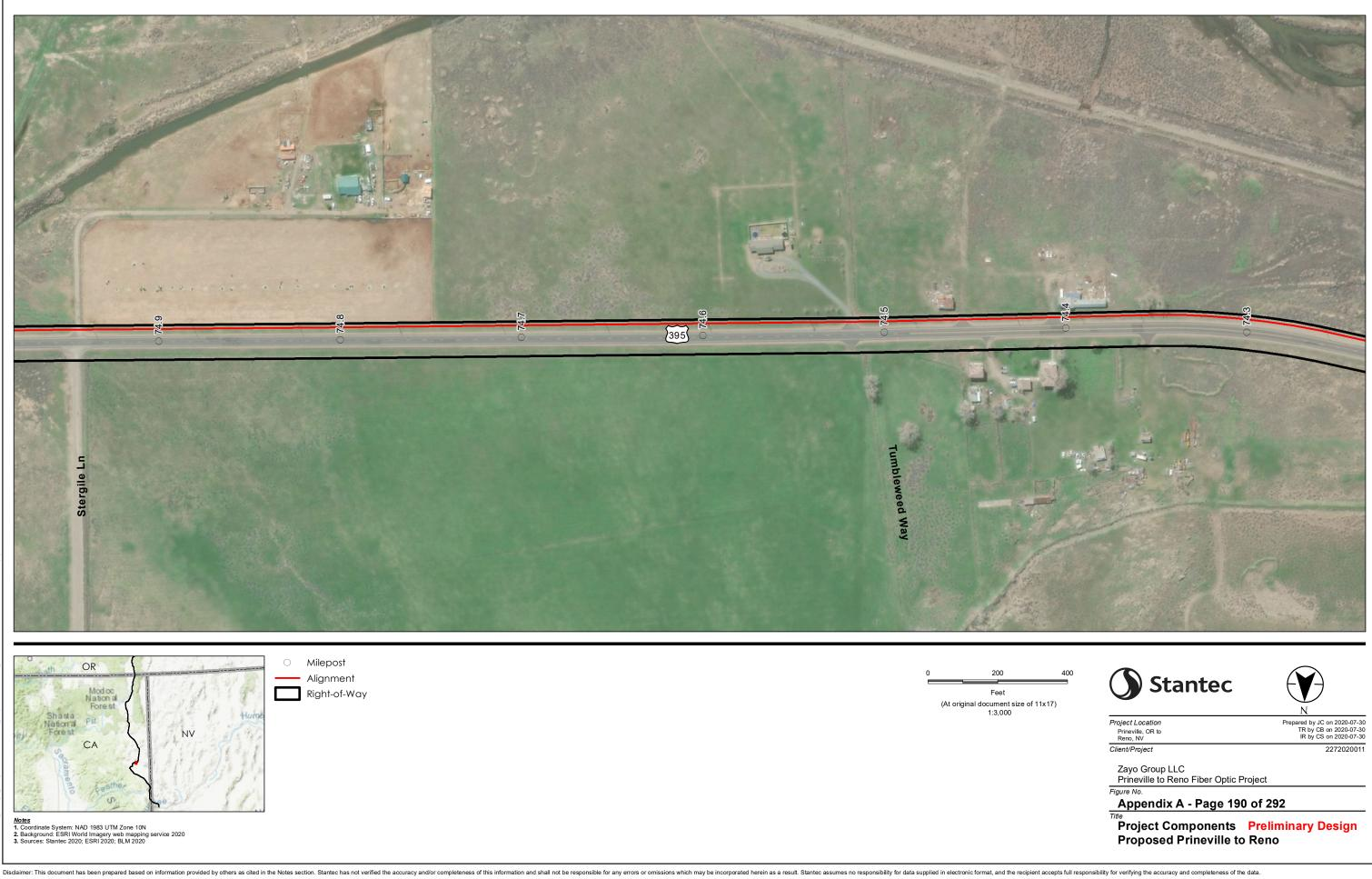


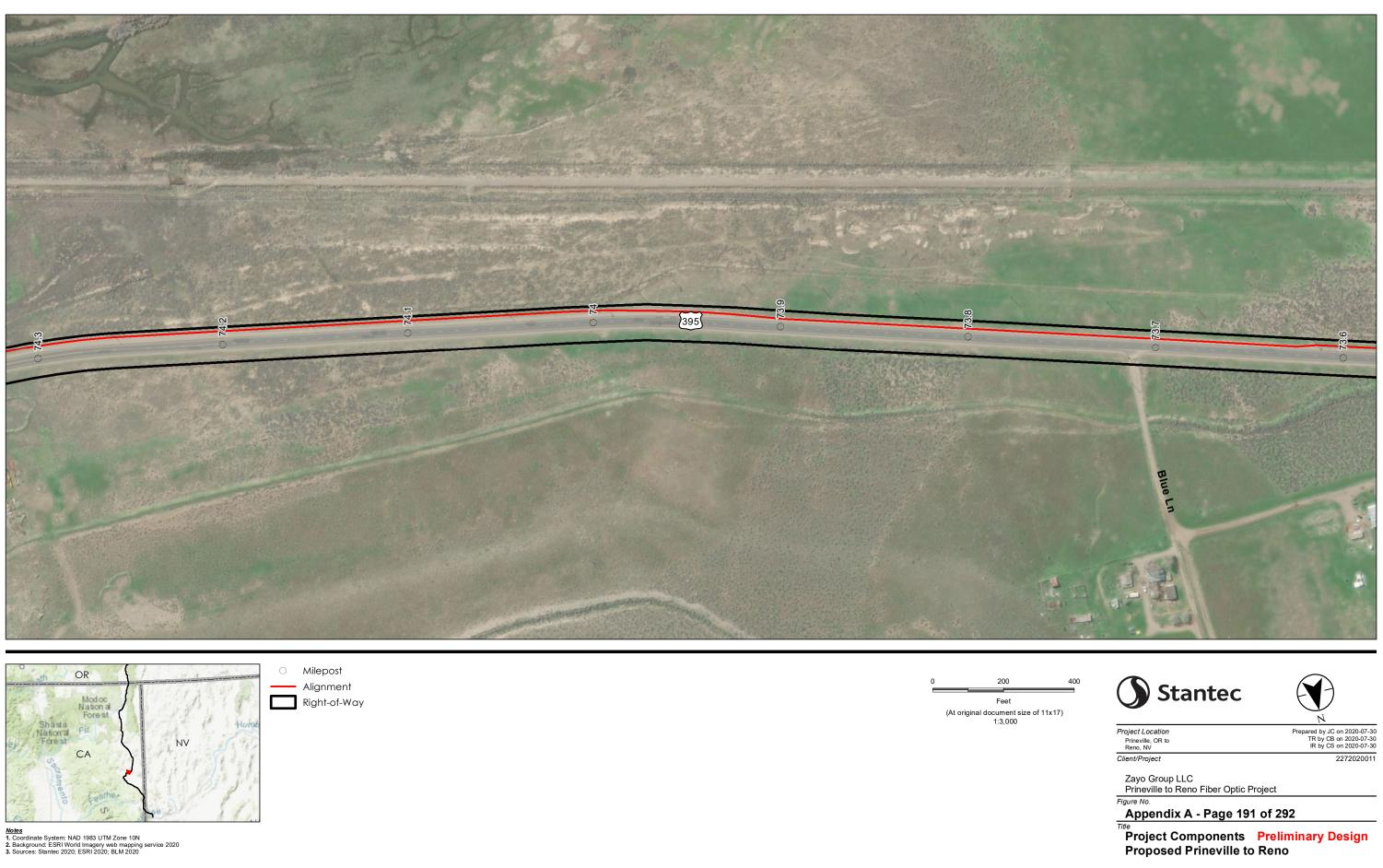




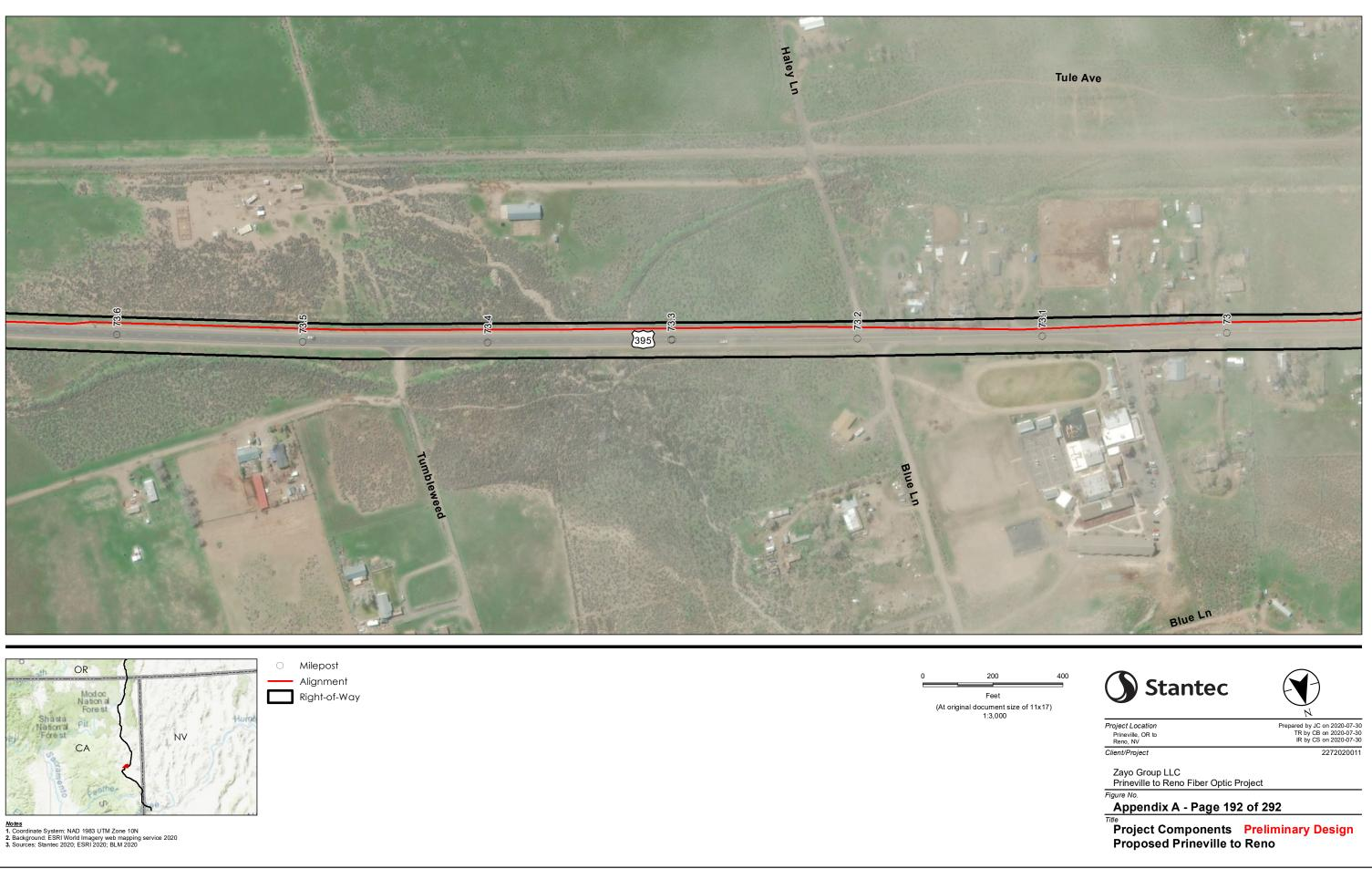




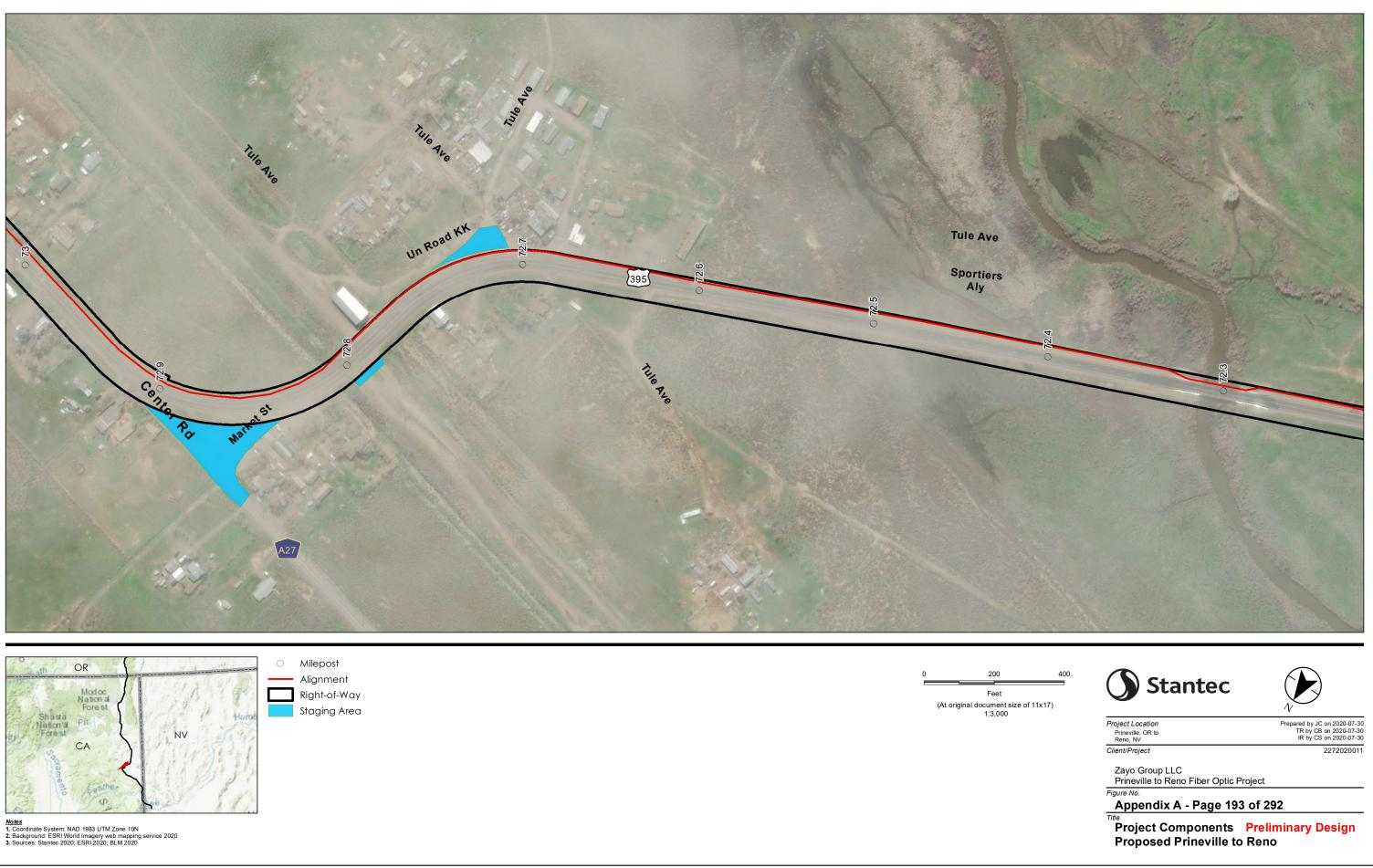




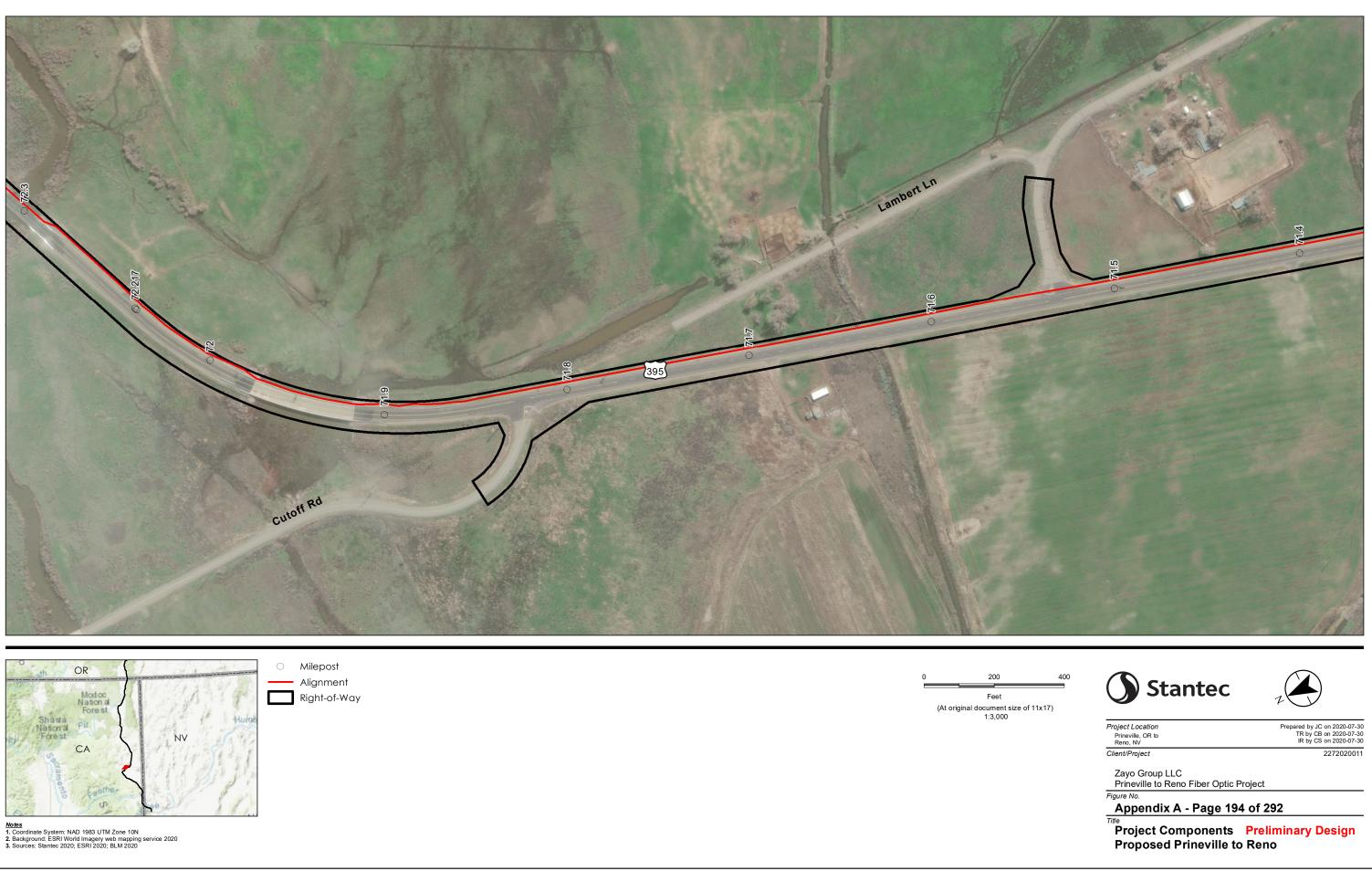




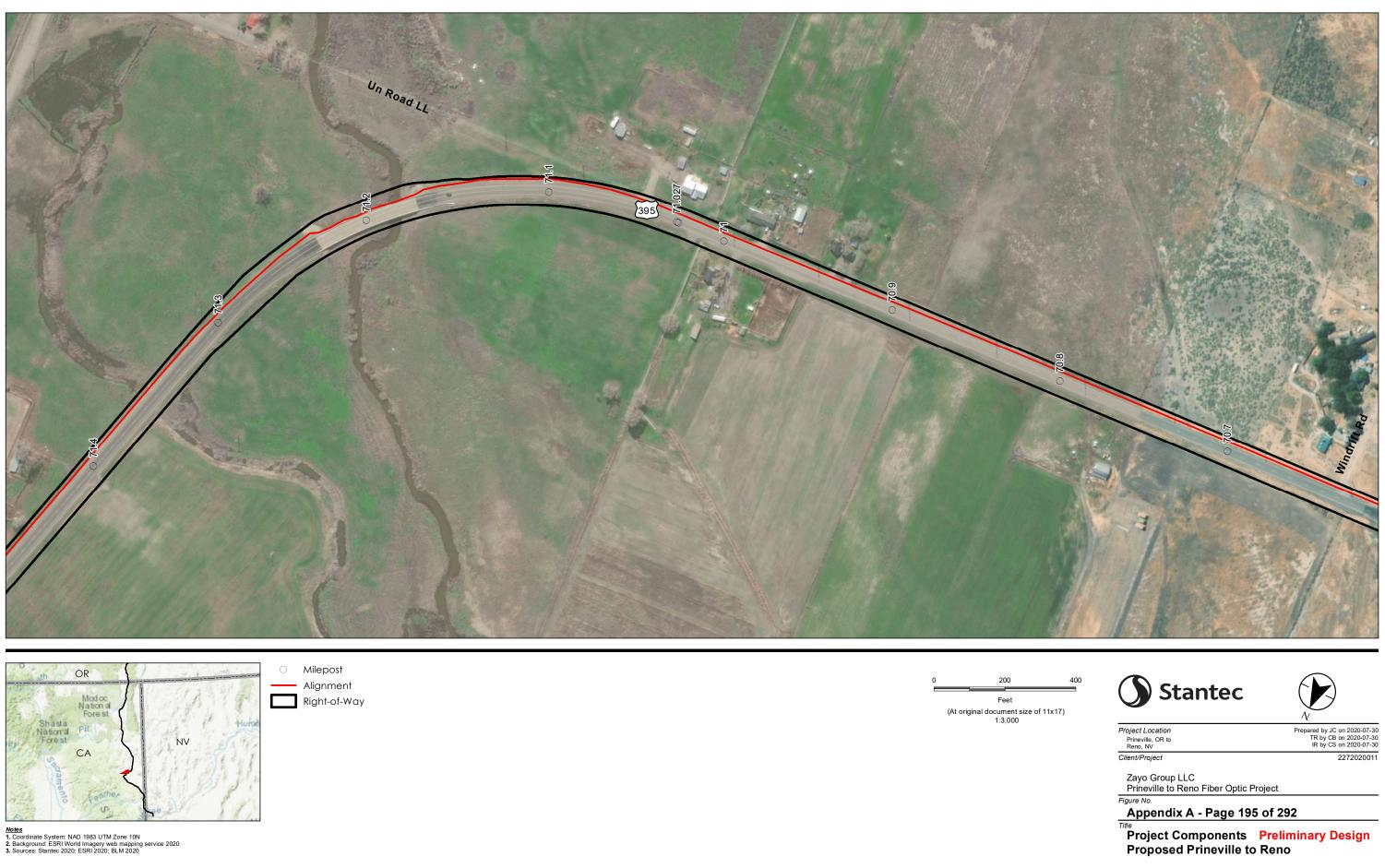


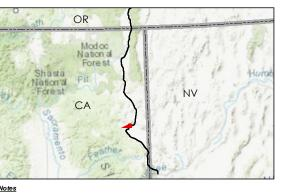












Notes 1. Coordinate System: NAD 1983 UTM Zone 10N 2. Background: ESRI World Imagery web mapping service 2020 3. Sources: Stantec 2020; ESRI 2020; BLM 2020





(At original document size of 11x17) 1:3,000

Notes 1. Coordinate System: NAD 1983 UTM Zone 10N 2. Background: ESRI World Imagery web mapping service 2020 3. Sources: Stantec 2020; ESRI 2020; BLM 2020

Disclaimer: This document has been prepared based on information provided by others as cited in the Notes section. Stantec has not verified the accuracy and/or completeness of this information and shall not be responsibility for data supplied in electronic format, and the recipient accepts full responsibility for verifying the accuracy and/or completeness of the data.

Project Location Prineville, OR to Reno, NV Client/Project

Prepared by JC on 2020-07-30 TR by CB on 2020-07-30 IR by CS on 2020-07-30 2272020011

Zayo Group LLC Prineville to Reno Fiber Optic Project

Figure No. Appendix A - Page 196 of 292

Title Project Components Preliminary Design Proposed Prineville to Reno

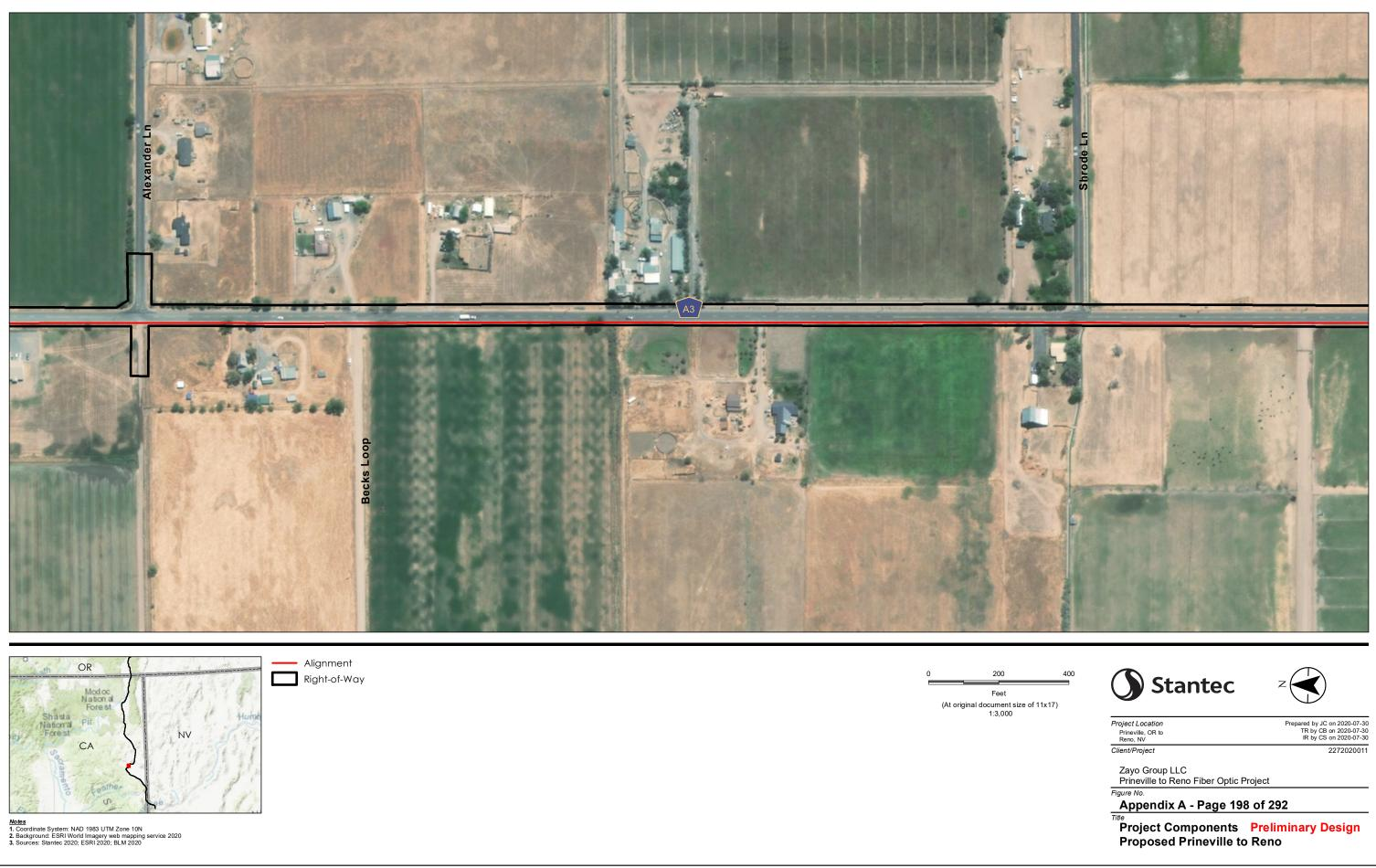


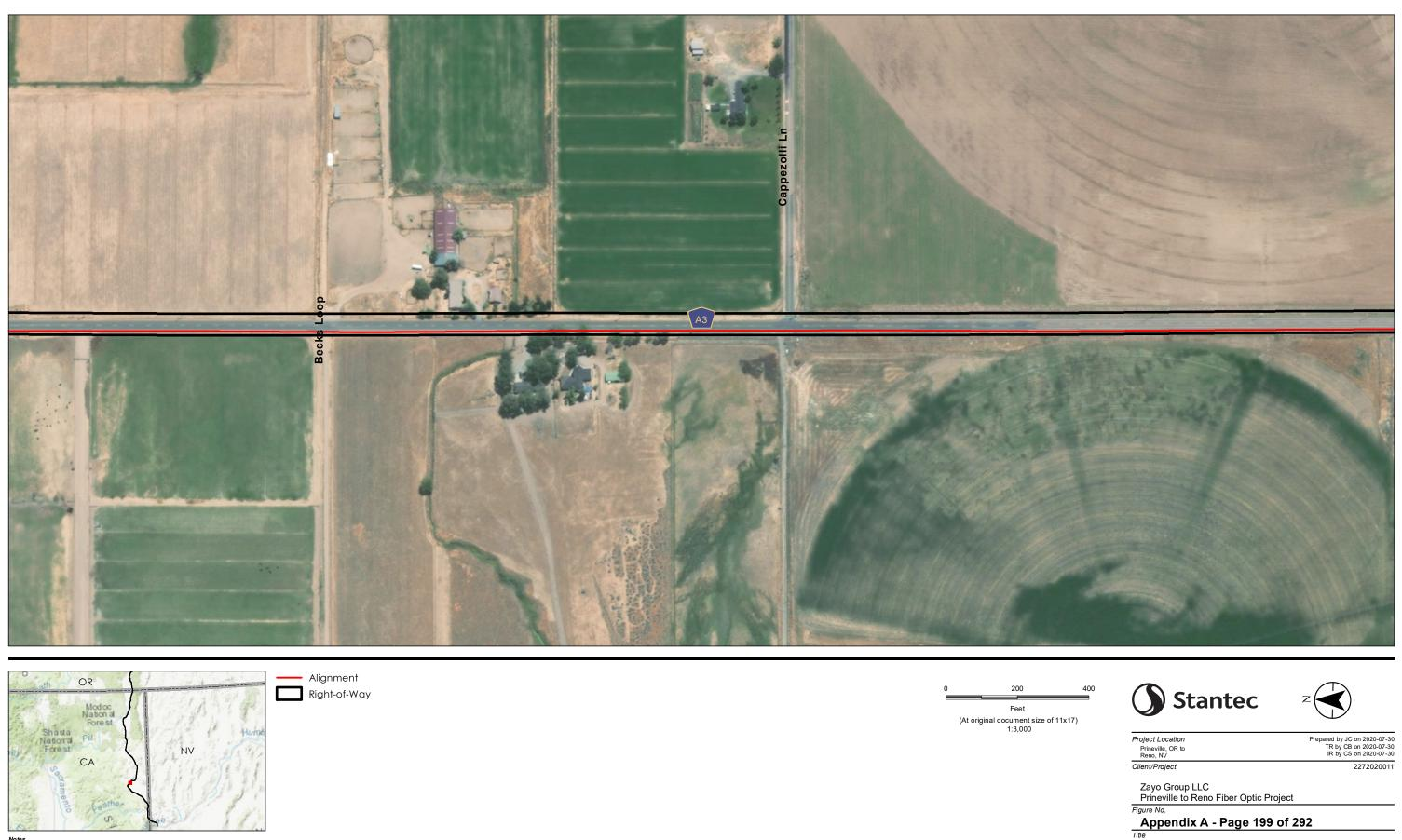


<u>Notes</u> 1. Coordinate System: NAD 1983 UTM Zone 10N 2. Background: ESRI World Imagery web mapping service 2020 3. Sources: Stantec 2020; ESRI 2020; BLM 2020

Disclaimer: This document has been prepared based on information provided by others as cited in the Notes section. Stantec has not verified the accuracy and/or completeness of this information and shall not be responsibility for data supplied in electronic format, and the recipient accepts full responsibility for verifying the accuracy and/or completeness of the data.

Title Project Components Preliminary Design Proposed Prineville to Reno







Notes 1. Coordinate System: NAD 1983 UTM Zone 10N 2. Background: ESRI World Imagery web mapping service 2020 3. Sources: Stantec 2020; ESRI 2020; BLM 2020

Disclaimer: This document has been prepared based on information provided by others as cited in the Notes section. Stantec has not verified the accuracy and/or completeness of this information and shall not be responsibility for data supplied in electronic format, and the recipient accepts full responsibility for verifying the accuracy and/or completeness of the data.

Title Project Components Preliminary Design Proposed Prineville to Reno

